Sue Churchill

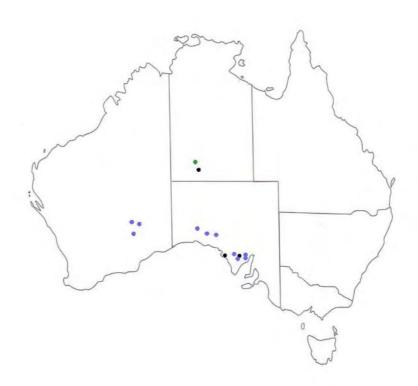
Wildlife Ecologist ABN 67 730 373 945 australianbats@yahoo.com.au 139 Geddes Street, Toowoomba, Queensland 4350 Ph (0431) 409772



Assessment of habitat availability for the Sandhill Dunnart *Sminthopsis psammophila* in Western Australia.

Sue Churchill December 2009

The Sandhill Dunnart has been captured at sites extending over a broad area of the southern Northern Territory, South Australia and Western Australia (Map 1).



Map 1. Distribution of Sandhill Dunnarts. Green indicates the type locality at Lake Amadeus in 1896, black dots represent sub-fossil records, blue indicates recent records (Pearson & Churchill 2008).

Sandhill Dunnart Habitat

The Sandhill Dunnart is known to occur on sandy substrates in arid and semiarid regions. The most consistent features of the habitat are the presence of hummock grass (*Triodia* species) and sand dunes. The remainder of the vegetation varies but is most commonly mallee or Marble Gum (*Eucalyptus gongylocarpa*), often with *Callitris verrucosa* and an associated complex shrub understorey (Pearson and Robinson 1989).

Although no detailed habitat assessment has been made for the Sandhill Dunnart there appear to be large areas of potentially suitable habitat types throughout the southern Great Victoria Desert.

The presence of large hummocks of hummock grasses (*Triodia* spp.) appears to be a critical factor for this species on Eyre Peninsula, South Australia, where suitable hummocks occur in areas approximately 8 to 20 years post-fire (Churchill 2001b).

Methods

The vegetation associations from known Sandhill Dunnart capture sites in South and Western Australia were used to summarise Sandhill Dunnart habitat (Appendix 1). This was compared with vegetation surveys conducted within and adjacent to the Tropicana Operational Area (B6 ecologia Environment report) and the Infrastructure Corridor (C5 Mattiske Consulting report) to assess the availability of potentially suitable Sandhill Dunnart habitat within the Tropicana JV area. Further comparisons were made using broad scale habitat mapping (A1 GHD - Landscape Assessment Report) to assess the availability of suitable habitat within the rest of Western Australia.

The potential habitat of Sandhill Dunnarts can broadly be categorised as:

- Prime: Core habitat that is functional and able to meet all the needs of a
 breeding population. Prime habitat has the highest likelihood of supporting a
 current population and therefore the highest likelihood of sampling. Note that
 actual sampling events are rare (high trap effort is usually required), even in
 the presumed best areas of habitat in the GVD.
- Likely: Meets the majority of the needs of a breeding population. May contain small, disjunct areas of Prime habitat within a matrix of lower quality habitat. Medium likelihood of successful sampling.
- Marginal: Sandhill Dunnarts my use (and occasionally be sampled) marginal habitat, but they will not often live in it. Marginal habitat is may be used for movement between patches of higher quality habitat, or for foraging if adjacent to appropriate cover/ breeding habitat.

1. Habitat Availability in the Tropicana Operational Area

Using the *ecologia* Environment 2009 report - TGP Operational Area Flora and Vegetation Assessment, there are several vegetation types potentially used by Sandhill Dunnarts in the Tropicana Operational Area. See Map 2. These areas are defined as:

Prime Habitat

e₁₉**L.t**₂**t**₇**H** Marble gum open woodland over *T. desertorum* or *T. basedowii* open hummock grasses on swales and lower dune slopes.

including subtypes **e**₁₉**L**.**d**₃**er**₁**St**₂**t**₇**H** Marble gum open woodland over *Dodonaea viscoe/Eremophila platythamnos* open shrubland over *T. desertorum* or *T. basedowii* open hummock grasses.

and subtype $e_{19}e_xL.xSt_7H$ Eucalyptus gongylocarpa/ E. youngiana/E. concinna open woodland over mixed open shrubland over T. desertorum open hummock grassland.

xS.t₂t₇**H** Isolated trees of marble gum over mixed shrub and *T. desertorum* and/or *T. basedowii* sparse hummock grassland on longitudinal dunes

Marginal Habitat

e_x**L.t**₂**H** Mixed Eucalypt woodlands over open shrublands over *Triodia* basedowii hummock grasslands.

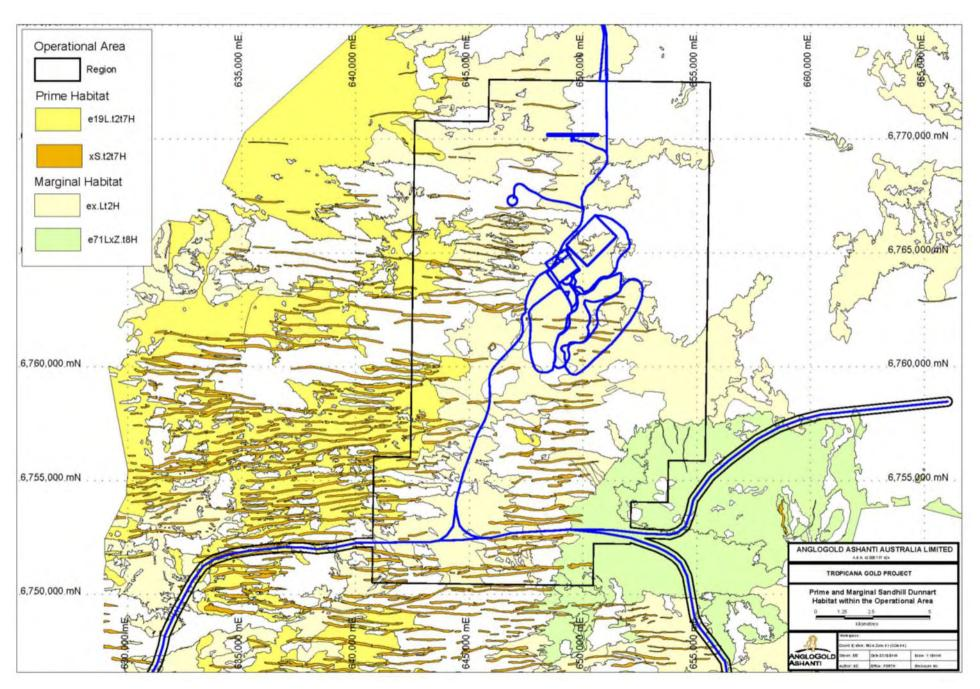
including subtypes $e_xL.a_{20}S.t_2H$ Eucalyptus youngiana, E. trivalva or E. leptopoda open mallee woodland over Acacia murrayana tall open shrub stratum over T. basedowii hummock grassland.

and subtype $\mathbf{e_{20}p_2L.xSt_2H}$ Eucalyptus youngiana, open woodland over Callitris preissii sparse tall open shrubland over mixed open shrubland over T. basedowii open to dense hummock grassland.

e₇₁**L.xZt**₈**H** *E. concinna* open mallee woodland over sparse to open low shrubs over *T. scariosa* open hummock grassland on undulating plains.

Conclusion

Although adjacent to large areas of Prime habitat, the majority of the proposed Operational footprint is situated in habitat considered Marginal for Sandhill Dunnarts.



Page 4

2. Habitat Availability in the Infrastructure Corridor

Using the C5 Mattiske Consulting - Flora and Vegetation Assessment of Infrastructure Corridor report the Sandhill Dunnart habitat includes:

Prime habitat

E4: Low Woodland to Low Open Woodland of Marble gum with *Callitris preissii* and *Eucalyptus* spp. Over mixed shrubs over *Triodia* spp. This community occurs of orange, red-orange, yellow orange and yellow sandy loams on mixed topographies.

Likely habitat

- **E13:** Open Shrub Mallee to Very Open Shrub Mallee of *E. leptophylla* with *E. trivalva*, *E. youngiana* and *Callitris preissii* over *Acacia helmsiana*, *Hakea francisiana* over *Triodia rigidissima*. This community occurs on orange-yellow sandy loams on flats and undulating plains.
- **E15:** Very Open Shrub Mallee of *E. youngiana* and mixed *Eucalyptus* spp. Over *Acacia desertorum*, *Bertya dimerostigma*, *Westringia cephalantha*, *Cryptandra distigma* with mixed shrubs over *T. desertorum*. This community occurs on orange sandy loams on lower slopes.

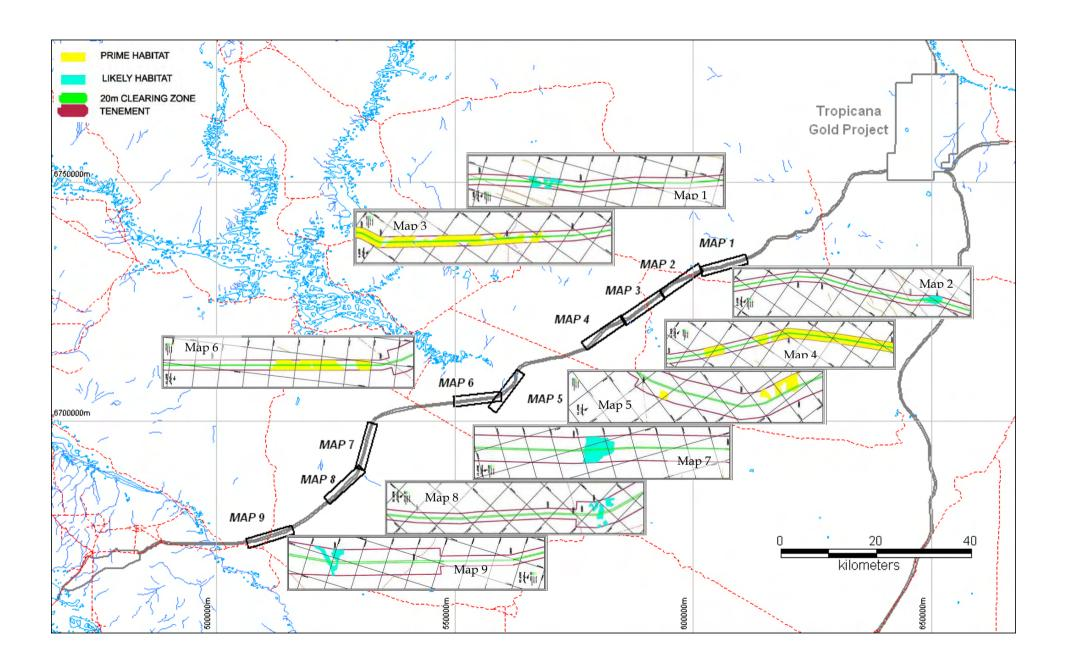
Marginal habitat

- **E12:** Open Shrub Mallee to Very Open Shrub Mallee of *E. platycorys, E. oleosa, E. horistes* and other *Eucalyptus* spp. over *Westringia cephalantha, Acacia sibina, Acacia hemiteles* over *Triodia* spp.. This community occurs on orange sandy loams on flats.
- **E14:** Very Open Shrub Mallee of *E. rosacea* with *Callitris preissii* over *Acacia sibina, Phebalium laevigatum* and low Myrtaceous shrubs over *Triodia* spp. This community occurs on orange sandy loams on flats.

The Mattiske Consulting 2009 report states (on p.25 Table 20) that within the survey area suitable Sandhill Dunnart habitat (E4 community) covers 1170.7ha of which 62.97ha (5.38%) is impacted by the corridor.

Conclusion

Although this report indicates that there are patches of vegetation that may be Prime or Likely Sandhill Dunnart habitat along the Infrastructure Corridor, most of these have been severely burned in the last few years making them unsuitable for at least the next decade.



3. Regional Habitat Availability in the Great Victoria Desert

In the GHD 2008 - Landscape Assessment Report on p.16 Table 2 lists the vegetation associations (Beard 1974) in the Great Victoria Desert and their area. These are the vegetation associations that are potential Sandhill Dunnart habitat.

Veg Assoc	Description	Area of habitat (ha).
84	Marble gum, mallee, <i>Triodia basedowii</i> between dunes	1,781,533
85	Marble gum, mallee, <i>T. basedowii</i> on sandplain	63,151,694
109	E. youngiana mallee over shrubs & T. basedowii	374,114
110	E. oleosa mallee over shrubs & Triodia scariosa	319,137
239	Marble gum & E. youngiana mallee over T. basedowii between dunes	1,036,406
1239	Marble gum & E. youngiana mallee over T. basedowii on sandplain	2,233,681

These vegetation associations are shown in colour in Map 3 (see pg 8). It can be seen that there are very extensive areas of possible Sandhill Dunnart habitat throughout the West Australian portion of the Great Victoria Desert.

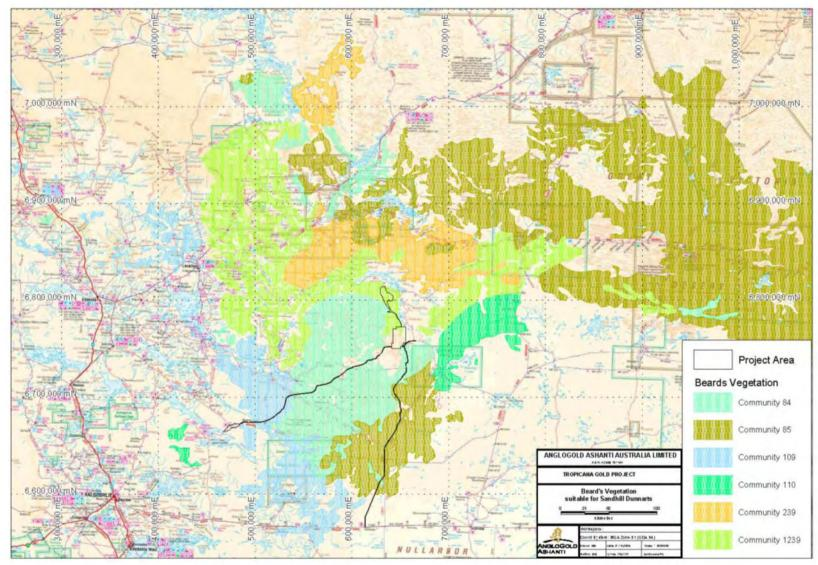
Most of the Tropicana Operational Area lies outside this and is considered not to be suitable Sandhill Dunnart Habitat. It is defined by Beard 1974 as Vegetation Association 19 comprising of 'low woodland with mulga between sand ridges" with an area of 2,866,289 ha.

4. Regional Habitat Assessment based on previous Sandhill Dunnart Surveys.

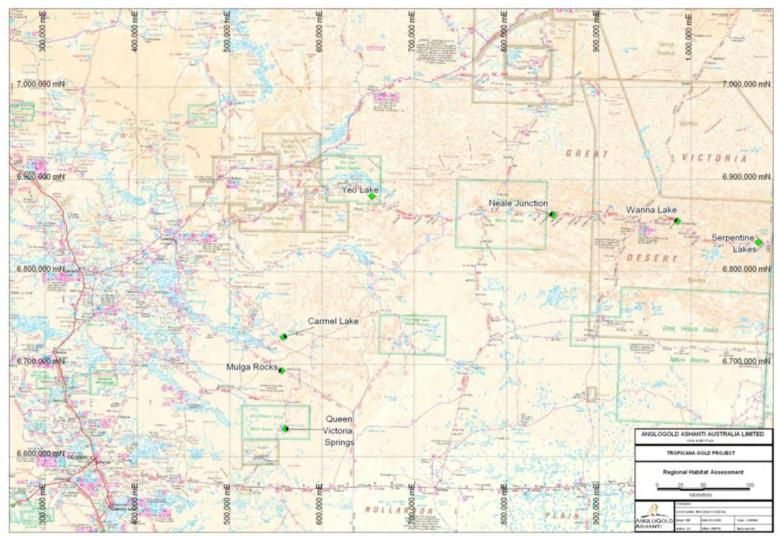
Between October – November 1999 an extensive Sandhill Dunnarts survey was undertaken over the Western Australian side of the Great Victoria Desert The survey extended from Kalgoorlie through to Mulga Rock and into the Queen Victoria Spring NR, then north past Lake Minigwal, to Yeo Lakes and east to Neal Junction and along the Anne Beadell Highway to Coober Pedy (Map 4 pg 9). In Western Australia five areas were surveyed using Pit and Elliott traps and a further two areas surveyed using only Elliott traps. The trapping was conducted over 15 nights with a total of 3950 trap nights, 3296 with Elliott traps and 654 with Pit traps. All these sites were either previous capture locations (Mulga Rock and Queen Victoria Springs NR) or were areas of apparently suitable habitat. No Sandhill Dunnarts were caught in this survey.

1 - 424 - 1 -		Data	0:4	Elliott	Pit	Total trap-
Latitude	Long	Dates	Site name	nights	nights	nights
			Queen Victoria			
30 27 37	123 37 39	25-26/10/99	Spring	390	0	390
29 53.37	123 35.15	21-25/10/99	Mulga Rock	714	204	918
29 33.38	123 36.13	28/10-2/11/99	Carmel Lake	824	216	1040
28 10 46	124 36 13	2-3/11/99	Yeo Lake	438	24	462
28 19 17	126 34 07	4/11/99	Neale Junction	195	12	207
28 20 24	127 56 44	4-7/11/99	Wanna Lake	540	198	738
28 30 49	128 50 48	7/11/99	Serpentine lakes	195	0	195
Total				3296	654	3950

It is my opinion that despite these results the area of suitable Sandhill Dunnart habitat is very extensive. There is a continuum of habitat from the known capture sites in Western Australia to those in South Australia. DNA analysis (Gaikhorst *et al*, in prep.) indicates genetic mixing of the populations and it would be reasonable to expect to find them in the intervening area.



Map 3 Beards vegetation Communities potential suitable for Sandhill Dunnarts



Map 4 Regional Sandhill Dunnart Assessment sites

References

Beard, J.S. 1974. Great Victoria Desert: Vegetation Survey of Western Australia 1:1,000,000 Vegetation Series Explanatory Notes to Sheet 3. University of Western Australia Press.

Churchill, S. 2001a. The ecology of the Sandhill Dunnart, *Sminthopsis psammophila*. Report to the Department for Environment and Heritage, South Australian Government.

Churchill, S. 2001b. Recovery Plan for the Sandhill Dunnart, *Sminthopsis psammophila*. Report to the Department for Environment and Heritage, South Australian Government.

ecologia Environment, 2009. Tropicana Gold Project, Flora and Vegetation Assessment of the proposed Operational Area and its surroundings. Report for Tropicana Joint Venture.

Gaikhorst, G., Lambert, C., Adams, A., Churchill, S. and Spencer, P.B.S, (in prep) Sandhill Dunnarts (*Sminthopsis psammophila*) show little differentiation between populations from South Australia and Western Australia. Submitted to Australian Mammalogy.

GHD, 2008. Tropicana Gold Project - Landscape Assessment. Report for Tropicana Joint Venture.

Hart, R.P., and Kitchener, D.J. 1986. First record of *Sminthopsis psammophila* (Marsupialia: Dasyuridae) from Western Australia. Records of the West Australian Museum. 13: 139-144.

Mattiske Consulting, 2009. Flora and Vegetation Survey, Pinjin Infrastructure Corridor L31/56, L31/57, L39/185 Tropicana Gold Project Operational Area Pinjin Station. Report for Tropicana Joint Venture.

Pearson, D.J. and Churchill S.K. 2008. Sandhill Dunnart, *Sminthopsis psammophila. The Mammals of Australia*. Third Edition, ed. S. Van Dyck and R. Strahan. Reed New Holland, Sydney.

Pearson D.J. and Robinson A.C. 1989. New records of the Sandhill Dunnart, *Sminthopsis psammophila* (Marsupialia: Dasyuridae) in South and Western Australia. Australian Mammalogy 13: 57-59.

Appendix 1. Summary of Habitat types at Sandhill Dunnart capture sites (from Churchill 2001a)

Northern Territory

The habitat at the type locality near Lake Amadeus is 30 m high parallel sand dunes covered with hummocks grasses (*Triodia* spp.). Between the dunes were small flats covered with stands of Desert Oaks (Spencer 1896a).

Great Victoria Desert, Western Australia.

At Mulga Rock, south-east of Lake Minigwal, in Western Australia, five specimens were caught in scattered locations in June/July 1985. The area is a mosaic of marble gum (*Eucalyptus gongylocarpa*) and mallee woodland, both over spinifex (*Triodia basedowii*) with some shrubs. Two animals were caught in a small area of broombush (*Melaleuca uncinata*) shrubland up to 2.5 m high with very little spinifex. The other three specimens were caught in areas of 20 to 30 percent cover of spinifex. The area consists of undulating sand plain with areas of well-defined parallel sand ridges up to 30 m high (Hart and Kitchener 1986).



(Photo. S. Churchill)

Figure 1. Typical Marble Gum (E. gongylocarpa) vegetation at the Mulga Rock site.

At Queen Victoria Spring (approximately 35 kms to the south of the Mulga Rock site) the vegetation is low open woodland of Marble gum (*E. gongylocarpa*) with occasional mallees and a diverse shrub layer. Beneath this shrub layer, spinifex (*Triodia basedowii*) provided 25% ground cover. The landform is an area of sand plain with low dunes present 1 km to the north and north-east (Pearson and Robinson 1989).

Great Victoria Desert, South Australia

Yarle Lakes site, South Australia, is within a corridor of parallel dunes that run north west from Ooldea and is part of the Ooldea Range. The vegetation is a low open woodland of mallee (*E. oleosa* and *E. socialis*), Bullock bush (*Alectryon*

oleifolium), Sandalwood (Santalum acuminatum), Mulga (Acacia aneura) and Black Oak or Belah (Casuarina pauper) with a diverse and very open shrub layer. Beneath this shrub layer spinifex (Triodia scariosa) provides 10 to 30% ground cover (Pearson and Robinson 1989).

The Ooldea site is within a large area of confused sand dunes, 10 to 15m high. The vegetation is low mallee woodland (*E. concinna*, *E. oleosa* and *E. socialis*) with False Sandalwood (*Myoporum platycarpum*) and denser clumps of Cypress (*Callitris verrucosa*). The shrub layer is diverse but very open with dense spinifex (*Triodia scariosa*) providing 30 to 70% of the ground cover (Pearson and Robinson 1989).

(Photo. S. Churchill)




Figure 2. Sand dune with spinifex and mallee at Ooldea.

The Mt Christie site is also in sand dunes. The vegetation is low open mallee (*E. striaticalyx, E. oleosa* and *E. socialis*) with False Sandalwood (*Myoporum platycarpum*)), Bullock bush (*Alectryon oleifolium*), Sandalwood (*Santalum acuminatum*), Mulga (*Acacia aneura*) and Black Oak or Belah (*Casuarina pauper*). The shrub layer is diverse and spinifex (*Triodia scariosa*) provides 10 to 30% of the ground cover (Pearson and Robinson 1989).



Figure 3. Vegetation on sand dunes at Mt Christie site, South Australia.

Eyre Peninsula, South Australia

At Mamblin in the Eyre Peninsula the country consists of parallel sand dunes 10 to 15 m high separated by valleys 200 to 300 m wide. The original vegetation was a uniform covering of mallee with an understorey of broombush (*Melaleuca uncinata*) and other shrubs. Semi-open areas of spinifex (*Triodia lanata*) appeared intermittently on the dune slopes. In the 1950's and 1960's large areas of scrub were being cleared from the interdune valleys but the vegetation on the sand dunes has been left largely intact, or was allowed to regrow after the initial clearances (Aitken 1971). This area has since been cleared for agriculture.

At Boonerdo, the vegetation and topography is very similar to Mamblin. All four specimens were captured, during land clearing operations, from an area immediately adjacent to the Hambidge Conservation Park (Aitken 1971). Unfortunately the Hambidge Conservation Park was badly affected in a wildfire, in January 2000, which burnt approximately 80% of the vegetation.

At the Cowell site the dunnarts were captured on a series of white sand dunes 10 to 25 m high along a property boundary. The vegetation to the south has been cleared for agriculture. The vegetation on the dunes comprised of mallee (*E. gracilis, E. incrassata, E. oleosa* and *E. socialis*) with Cypress, (*Callitris verrucosa*) and *Hakea francisciana*. There is an understorey of mixed shrubs and 30 to 85% ground cover of spinifex (*Triodia irritans*). The area was extensively burnt in a wildfire on 8 November 1990.



Figure 4. Dune vegetation at the Cowell site. This vegetation did not get burnt in the 1990 fire and supports a denser shrub layer and less spinifex than the burnt areas.

(Photo. S. Churchill)




Figure 5. Vegetation at the Middleback site. This is regrowth vegetation from the 1990 fire. Middleback Range is in the background.

The Middleback site is to the west of the Middleback Range and comprises parallel sand dunes 10 to 20 m high. The vegetation consists of mallee overstorey containing a mix of species including *Eucalyptus socialis*, *E. gracilis*, *E. incrassata*, *E. oleosa* and *E. brachycalyx*. The understorey contains a variety of shrubs such as *Alyxia buxifolia*, *Eremophila scoparia*, *Senna artemissioides*, *Hakea francisiana* and *Melaleuca lanceolata* and *Dodonaea viscosa*. *Triodia irritans* is the dominant ground cover and provides 10 to 90% cover.

Throughout its range the observed habitat of Sandhill Dunnarts consists of sandy areas usually in or near to sand dunes. The vegetation is mallee or open eucalypt woodland usually with a diverse shrub layer and a ground cover of spinifex hummocks (10 to 70% cover). This habitat type is widespread throughout the Great Victoria Desert and much of inland Australia.