



TROPICANA JOINT VENTURE AngloGold Ashanti Australia Limited \ A.B.N. 42 008 737 424 GPO Box B91\ Perth \ WA 6831 \ Australia Tel +61 8 9265 2000\ Website: www.AngloGoldAshanti.com

21 December 2021

Stuart Cowie Executive Director – Compliance and Enforcement Department of Water and Environmental Regulation Locked Bag 10 Joondalup DC, WA 6919

Dear Stuart,

Tropicana Gold Project Ministerial Statement No. 839 – 2020/2021 Annual Compliance Assessment Report.

In accordance with Condition 4-6 of Ministerial Statement No. 839, please find enclosed the 2021 Annual Compliance Assessment Report for the Tropicana Gold Mine. The report has been prepared in accordance with the Tropicana Gold Mine Compliance Assessment Plan and covers the period 24 September 2020 – 23 September 2021.

If you have any enquiries, please contact Rosemarie Lane, Manager Environment Operations, at tgmapprovals@anglogoldashanti.com or on 9265 2215.

Yours sincerely,

Thare

Rosemarie Lane Manager Environment Operations AngloGold Ashanti Australia Limited

Enclosed: CAR20201222 "Tropicana Gold Mine Ministerial Statement No 839 Annual Compliance Assessment Report"

AngloGold Ashanti Australia Ltd is the Manager of the Tropicana Joint Venture and is acting as agent severally for each of the Joint Venturers in their respective percentage interests in the Joint Venture from time to time, with such interests currently being AngloGold Ashanti Australia Limited 70% and Regis Resources Limited 30%. The obligations and liabilities of the Joint Venturers are several only, in accordance with their respective percentage interests.

Tropicana Joint Venture

Tropicana Gold Mine (TGM) Ministerial Statement No 839 Annual Compliance Assessment Report 24 September 2020 to 23 September 2021

21st December 2021

Document Reference: CAR20211221











Tropicana Gold Project, Annual Compliance Assessment Report

Ministerial Statement No. 839

This report has been developed by AngloGold Ashanti Australia on behalf of the Tropicana Joint Venture.

Revision	Author	Reviewer	Date
Draft - for internal review	L Pradella	J Baker	14/12/2021
Final – for review and release	L Pradella	R Lane	21/12/2021





TABLE OF CONTENTS

1	Int	troduction	1
	1.1	Approvals History	1
2	Cu	urrent Status	
3	Со	ompliance	6
4	En	nvironmental Monitoring and Management	7
	4.1	Groundwater Monitoring	7
	4.2	TSF Seepage Mitigation Project	
	4.3	Stormwater Monitoring	
	4.4	Vegetation Monitoring	
4	4.5	Fauna Monitoring	
5	En	ndorsement	10

TABLES

Table 1: Non-substantial changes to MS839 Key Characteristics	2
Table 2: Tropicana Gold Project Key Characteristics Table Status Report	4
Table 3: Current Equiped TSF Recovery Bores	8

FIGURES

Figure 1: General Location of the Tropicana Gold Mine	12
Figure 2: Water Supply and Operational Development Envelopes	13
Figure 3: Operational Area Disturbance Footprint	14
Figure 4: MS839 Groundwater Monitoring Bore Locations	15
Figure 5: Storm Water Monitoring Locations	16
Figure 6: Vegetation condition monitoring quadrat locations (2021)	17

APPENDICES

- Appendix A: Tropicana Gold Project Ministerial Statement No. 839 Audit Table
- Appendix B: Rehabilitation Summary
- Appendix C: Groundwater Monitoring
- Appendix D: Stormwater Monitoring
- Appendix E: Water Quality Monitoring Methodology Internal Audit
- Appendix F: Threatened Species and Communities Management Strategy Internal Audit
- Appendix G: Ground Disturbance Permits (GDPs)
- Appendix H: Vegetation Monitoring Report





1 Introduction

The Tropicana Gold Mine (TGM) (the Project) is an open cut and underground gold mine located approximately 330 kilometres (km) east northeast of Kalgoorlie on the western edge of the Great Victoria Desert (GVD) (Figure 1). The Project is a joint venture (Tropicana JV) formed in 2002 between AngloGold Ashanti Australia Ltd (70% and manager) and Independence Group NL – IGO (30%). As of 31 May 2021, AFB Resources Pty Ltd (a wholly owned subsidiary of Regis Resources Limited) acquired the IGO 30% stake.

The Project was approved under the *Environmental Protection Act 1986* (EP Act) in September 2010 and issued with Ministerial Statement No. 839 (MS839). Condition M4.6 of MS839 requires the preparation and submission of an annual Compliance Assessment Report (CAR) for the preceding 12 months.

This CAR has been prepared to meet Condition M4.6 and covers the period 24 September 2020 to 23 September 2021 (the reporting period). The TGM Ministerial Statement of Compliance and audit compliance table for the reporting period is provided in Appendix A.

The TGM is comprised of:

Operational area

Open pits, underground operation, waste landforms, stockpiles, tailings storage facility, processing plant, mine village, aerodrome and other supporting infrastructure.

Infrastructure corridor

Including an access road and communications corridor linking the operational area to existing communications and road networks of the Goldfields regions. This corridor is referred to as the Pinjin Corridor.

• Process water supply area

Containing the Process Water Supply Borefield (PWSB) and Kamikaze Borefield.

This is the eleventh CAR prepared by AngloGold Ashanti Australia (AGAA) on behalf of the Tropicana JV for the Project and has been prepared in accordance with the approved Compliance Assessment Plan (CAP) dated 13 December 2010 prepared and submitted to the Office of the EPA in 2010.

1.1 Approvals History

Subsequent to the issuance of MS839 in September 2010, the Tropicana JV has sought and gained approvals under section 45C of the EP Act to implement non-substantial changes to the original approved Project (Table 1).







Application	Date Approved	Element	Original Proposal	Approved Change to Proposal
Tailings Storage Facility Design – Two Cell vs. Single Cell. August 2012	19 November 2012	Tailings Storage Facility	Up to 7 mtpa; two-cell paddock tailings storage facility with possible in-pit TSF deposition. Maximum height of 372 mRL. Approximately 1330 m wide by 1850 m.	Up to 7 mtpa; single-cell paddock tailings storage facility with possible in-pit deposition. Maximum height of 372 mRL. Maximum 292 ha footprint.
Water Supply Area		Mining Rate	Up to 75 mtpa (ore and waste)	Removed as not a significant key characteristic relevant to the environment.
Increased Footprint and Abstraction Volume.		Stripping ratio	8:1	Removed as not a significant key characteristic relevant to the environment.
September		Water Supply	Up to 7GL/year	Up to 9 GL/year
2014		Mine Access Road	Pinjin Option – 370 km (~210 km of road construction)	Pinjin Route – 370 km (~210 km of road construction.
		Communications	Fibre Optic or Microwave via either Pinjin or Tropicana Transline Corridor	Removed as not a significant key characteristic relevant to the environment.
	17	Main Power Supply	Onsite power station with an installed capacity of up to 40 Mw	Removed as regulated under Part V of the <i>Environmental Protection Act</i> 1986.
	December 2014	Disturbance Area	Not more than 3,440 ha comprising: • Operational area – 2,570 ha • Water supply area – 200 ha • Infrastructure area – 670 ha	 Not more than 3,540 ha comprising: Operational area – 2,570 ha within 27,241 ha Operational Development Envelope. Water supply area – 300 ha within 19,663 ha Water Supply Area Development Envelope. Infrastructure areas – 670 ha within 4,269 ha Infrastructure Development Envelope.
		Figures	Figure 1 – Regional location of mine site Figure 2 – Proposal footprint and conceptual layout of key components	Figure 1 and 2 of Schedule 1 replaced by: Figure 1: Development Envelopes Table 2: Development Envelopes – Map Grid of Australia (MGA) Zone 51 Coordinates.
Operational Area Waste		Overburden and waste	Not more than 800 mt	Not more than 800 mt placed in waste landforms.

Table 1: Non-substantial changes to MS839 Key Characteristics





Application	Date Approved	Element	Original Proposal	Approved Change to Proposal
Landform. October	8	Waste landform	Not more than 1,200 hectares. Maximum height 375 mRL. Slope with maximum angle of 15 degrees	Not more than 1,200 hectares. Maximum height 417 mRL including rehabilitation cover. Slope with maximum angle of 15 degrees.
	December 2016	Tailings Storage Facility (TSF)	Up to 7 mtpa; single-cell paddock tailings storage facility with possible in-pit deposition. Maximum height of 372 mRL. Maximum 292 ha footprint.	Single-cell tailings storage facility with possible in-pit deposition.
		Short Description	The construction and operation of an open-cut gold mine and associated infrastructure, located approximately 330 km east northeast of Kalgoorlie and 200 km east of Laverton.	The construction and operation of a gold mine utilising open-cut and underground mining methods, and associated infrastructure located approximately 330 km east northeast of Kalgoorlie and 200 km east of Laverton.
Operational Area Underground Mining	18 April 2019	Disturbance Footprint	 Not more than 3540 ha comprising: Operational area – 2570 ha within a 27,241 ha Operational Development Envelope. Water supply area – 300 ha within a 19,663 ha Water Supply Area Development Envelope. Infrastructure areas – 670 ha within a 4269 ha Infrastructure Development Envelope. 	 Not more than 3540 ha comprising: Operational area – 2570 ha within a 27,241 ha Operational Development Envelope. Water supply area – 300 ha within a 19,663 ha Water Supply Area Development Envelope. Infrastructure areas – 670 ha within a 18,494 ha Infrastructure Development Envelope.
		Figures		Figure – all previous Figures in Attachment 3 are replaced by the following: Figure 1 Tropicana Gold Project Development Envelope
	-	Table 4		Table 4: Development EnvelopeCoordinatesCoordinates defining the TropicanaGold Project development envelopeare held by the Department of Waterand Environmental Regulation,document reference number 2019-1554437706567.
Water Supply Kamikaze Borefield	13 October 2020	Water Supply	Up to 9 GL/year	Up to 9 GL/year with no more than 4 GL/year from the Kamikaze Borefield.





2 Current Status

The Project status remained in operation during the reporting period. Key activities undertaken during the reporting period included:

- Continuation of mining in the Tropicana, Boston Shaker and Havana Open Pits.
- Continuation of mining in the Boston Shaker Underground.
- Continued Processing plant operation and gold production.
- Groundwater abstraction from the Process Water Supply Borefield.
- Groundwater abstraction from the Kamikaze Borefield.

Table 2 provides an overview of the Project's key characteristics and current status while the updated disturbance footprint is shown in Figure 1, Figure 2 and Figure 3.

Table 2: Tropicana Gold Project Key Characteristics Table Status Report

Element	Description	Status / Comment
	General	
Project Life	Approximately 15 years of mining; total project duration up to 25 years (including post closure monitoring)	Mining and Processing activities continued at a steady rate during the reporting period
Disturbance footprint	 Not more than 3,540 ha comprising: Operational area – 2,570 ha within 27,241 ha Operational Development Envelope. Water supply area – 300 ha within 19,663 ha Water Supply Area Development Envelope. Infrastructure areas – 670 ha within 18,494 ha Infrastructure Development Envelope. 	Reporting period total disturbance: Total Area: 3103.59 ha Operational Area: 2276.47 ha Water Supply Area: 203.97 ha Infrastructure Area: 623.14 ha
	Physical Elements	
Number of pits	Up to 4	3 current Open Pits (Tropicana, Havana and Boston Shaker)
Open pit voids	Not more than 400 hectares	Current open pit area: 369.38 ha
Maximum length of pit/s	6 km (if pits combine)	Current max. open pit length (all): 5.2 km (Tropicana/Havana/Havana South (4.2km) combined plus Boston Shaker (1km))
Maximum width of pit	1.5 km	Current maximum width of Havana pit is approximately 1.1 km
Waste landform	Not more than 1200 hectares. Maximum height 417 mRL including rehabilitation cover. Slope with maximum angle of 15 degrees.	Current Waste landform area: 744.76 ha Current max height: 407.7 mRL (AHD71).





Element	Description	Status / Comment	
Mine access road	Pinjin Route –370 km (~210 km of road construction)	Pinjin Mine Access Road construction was completed during the 2012 reporting period.	
Aerodrome	All weather strip 2.4 km	Aerodrome completed and commissioned. 2.1 km all weather strip.	
Water Pipeline	Approximately 50 km in length from the borefield (located north northwest of Operational Area) to process plant	Pipeline completed and commissioned. Pipeline length is approximately 42 km.	
Tailings Storage Facility (TSF)	Single-cell tailings storage facility with possible in-pit deposition.	Single-cell TSF constructed and operated.	
	Operational		
Overburden and waste	Not more than 800 mt placed in waste landforms.	Total of 421.74 Mt of waste material placed within the following waste landforms: LEA – 240.12 Mt LTA – 46.31 Mt LWE – 135.31 Mt	
Water Supply	Up to 9 GL / year	5.42 GL in reporting period	
Dewatering Rate 1,000 to 5,000 kL/day		171,407 kL total volume dewatered during reporting period. Average dewatering rate of 476.13 kL per day.	

Note – Data recorded as at 30 September 2021







3 Compliance

This CAR represents the eleventh reporting period for TGM and the eight full operating period for TGM, with the processing plant commencing operation during September 2013.

During the 2021 reporting period the Tropicana JV was compliant with all ministerial conditions associated with the Conditions of MS839. The Statement of Compliance and completed audit table providing further detail on compliance with conditions is included in Appendix A.

In accordance with the CAP, the CAR for the 2021 reporting period will be made publicly available once the Tropicana JV has received acknowledgement from the Department of Water and Environmental Regulation (DWER) that the report has been accepted. A copy of the CAR 2021 will then be publicly available on the Tropicana JV website.

No changes have been made to the previously approved CAP during this reporting period (Condition 4.1 of MS839).







4 Environmental Monitoring and Management

During the 2021 reporting period groundwater, storm water, vegetation condition and fauna monitoring programs were undertaken, and the results were analysed. Details of monitoring activities conducted throughout 2021 and further analysis on monitoring results is provided to the Department of Mines, Industry Regulation and Safety (DMIRS) and DWER in separate annual reports.

4.1 Groundwater Monitoring

Groundwater monitoring from the eight monitoring bores installed around the TSF and waste landform footprints (Figure 4) was undertaken throughout the reporting period. A summary of results from the sampling events are provided in Appendix C Results obtained from these monitoring bores were compared with trigger values which were established in 2014. Analysis of results indicates that changes in groundwater quality (baseline groundwater quality +/- 10%) has occurred at some monitoring bores.

ENVMB001, located to the north of the TSF, has displayed results for multiple parameters that are above baseline water quality triggers values, including Calcium (Ca), Chloride (Cl), Cobalt (Co), Magnesium (Mg), Sodium (Na), WAD Cyanide (Cn), Electrical Conductivity (EC) as well as Total Dissolved Solids (TDS). Groundwater quality changes at ENVMB001 are influenced by the operation of the nearby TSF.

Conversely, monitoring for ENVMB004 has recorded results below the minimum trigger values for multiple parameters, including Bicarbonate Alkalinity (CaCO₃), Boron (Bo), Chloride (Cl) and Sulphate (SO₄). Results recorded lower than the minimum trigger value are considered to be associated with natural fluctuations in groundwater quality and not associated with operational activities.

Localised changes in groundwater quality are not considered to have any detrimental impact to environmental values. The existing groundwater environment is typically saline to hypersaline and has no known beneficial users. No stygofauna were identified within the Operational Area during baseline surveys. Monitoring of vegetation condition in proximity to operational areas has not identified any impacts to vegetation health associated with changes in groundwater quality.

It is anticipated during the next reporting period that ENVMB007 will be destroyed due to expansion of the waste rock landform west (LWE) footprint and as such will be removed from future monitoring and reporting upon its destruction. Ground water levels have remained relatively stable since monitoring commenced with groundwater levels rising slightly from 43.42 mBGL in October 2015 to 42.65 mBGL in September 2021 indicating no clear impacts from operational activities. No upper trigger values were exceeded during the reporting period (Appendix C).

4.2 TSF Seepage Mitigation Project

In 2016, AGAA implemented a Seepage Mitigation Project to mitigate localised rises in groundwater levels in proximity to the Tailings Storage Facility (TSF) to reduce the potential for future impacts of shallow saline groundwater on vegetation. The Seepage Mitigation Project was continued throughout the reporting period.







Table 5. Current Equiped 15F Recovery Bores				
TSF Recovery Bore	Date of Pump Installation	Location	Cumulative Abstraction (m3/hr)	
TSFRB005	September 2016	North of TSF	(113/111)	
	-		4	
TSFRB007	September 2016	North of TSF	-	
TSFRB010	October 2016	North of TSF	_	
TSFRB009	December 2016	North of TSF		
TSFRB017	July 2018	North of TSF		
TSFRB019	July 2018	South of TSF		
TSFRB022	November 2018	South of TSF		
TSFRB006A	December 2018	North of TSF		
TSFRB025	January 2021	TSF Causeway		
TSFRB049	April 2019	South of TSF		
TSFRB025	April 2019	TSF Wall	-	
TSFRB038	May 2019	South of TSF		
TSFRB061	June 2019	South of TSF	~ 180 - 190 m3 /hr	
TSFRB041	July 2019	North of TSF		
TSFRB057	July 2019	North of TSF		
TSFRB050	July 2019	South of TSF		
TSFRB058 *	October 2019	West of TSF		
TSFRB059 *	November 2019	West of TSF		
TSFRB063 *	December 2019	West of TSF		
TSFRB060 *	December 2019	West of TSF	-	
TSFRB062	January 2020	North of TSF	-	
TSF Trench Pond	February 2020	North of TSF		
TSFRB078	November 2020	South-east of TSF		
TSFRB079	November 2020	South-east of TSF		
TSFRB080	November 2020	South-east of TSF	1	

Table 3: Current Equiped TSF Recovery Bores

* Decommissioned bores November 2020

AGAA will continue to monitor groundwater across the TGM and will implement additional mitigation actions as and when required to minimise the environmental impacts of the operation.

4.3 Stormwater Monitoring

Stormwater (previously referred to as surface water) monitoring sites have been established around the TSF and waste landforms (Figure 5) as required by Condition 8.2. Due to the absence of continuous standing surface water, samples from these locations have only been obtained following rainfall events where there is stormwater runoff (>20 mm rainfall in 24 hours). Results from stormwater sampling locations are provided in Appendix D.

4.4 Vegetation Monitoring

Monitoring of vegetation condition and abundance is required on an annual basis across TGM in accordance with Condition 5-2 of MS839. A Vegetation Monitoring Strategy (VMS) was developed in 2011 to achieve the requirements of Condition 5-2. The VMS was designed using an integrated remote sensing (entire site) and targeted field assessment (local scale) approach to detect and quantify decline in vegetation condition that may result from any of the identified impacting processes. In 2021 health and cover indices were recorded using a combination of remote sensing and field assessment techniques.





The VMS establishes the vegetation monitoring triggers for the Project. Triggers relate to native vegetation cover and productivity, indicator species, clearing boundaries, weeds, and rehabilitation. The 2021 program involved an assessment of the survey findings against four of the Project triggers – Trigger 1 (25% deviation in cover or productivity within monitoring (impact) sites relative to reference sites), Trigger 2 (25% deviation of indicator species within monitoring (impact) sites relative to reference sites), Trigger 5 (Identification of a weed species in a site where it had not previously been recorded) and Trigger 6 (25% increase of weed species in abundance or cover relevant to reference site) as outlined in the VMS.

The 2021 monitoring program was undertaken by Eco Logical Australia Pty Ltd in September 2021 (Appendix H). The monitoring program involved assessment of high resolution digital multi-spectral imagery and field survey verification at 112 quadrats (20m by 20m in size). The locations of the vegetation monitoring sites are shown in Figure 6.

Exceedances of Trigger 1 were identified at eleven sites throughout the Operational Area, Infrastructure Corridor and Borefield (Water Supply Area), in comparison with seven sites in the 2020 monitoring program. All changes that were detected and exceeded the threshold values for Trigger 1 for the survey were assessed to be due to natural process and not due to operational activities. The primary causes of Trigger 1 exceedances were the natural growth of vegetation since the baseline was established and fire events initially reducing overall foliar cover followed by post-fire regeneration of the vegetation.

Overall, no impact sites in any of the three development envelopes (Operational Area, Infrastructure Area and Water Supply Area) require any management under Triggers 1, 2, 5 or 6 as identified changes exceeding the 25% deviation threshold between the impact and reference site were judged to be not due to mining related activities.

4.5 Fauna Monitoring

Fauna monitoring conducted during the reporting period has included:

- Daily wildlife inspections at the Tailings Storage Facility (TSF).
- Fauna observations at the TSF by Donato Environmental Services (DES) to support the TGM Cyanide Code certification. Fauna monitoring by DES is normally conducted on a quarterly basis, but due to COVID-19 DES personnel were unable to travel to Western Australia between February and October 2020 and between April and October 2021.
- Photographic monitoring of artificial water sources (Plate 1 to Plate 3).

Several artificial water sources have been established around the TSF to provide an alternate water source for wildlife which are monitored via motion sensing cameras and periodically reviewed. Photographic monitoring has captured a number of fauna species utilising the artificial ponds including a variety of birds, marsupials, mammals and reptiles.

Tropicana Gold Mine



Annual Compliance Assessment Report



5 Endorsement

This Report has been endorsed by:

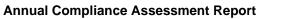
Mr Stephen Perkins General Manager Tropicana Gold Mine AngloGold Ashanti Australia

I have reviewed this document and accept that the information provided is an accurate account of the activities undertaken during the current reporting period (24 September 2020 to 23 September 2021).

Date: 21 December 2021

Stephen Perkins General Manager Tropicana Gold Mine AngloGold Ashanti Australia







FIGURES



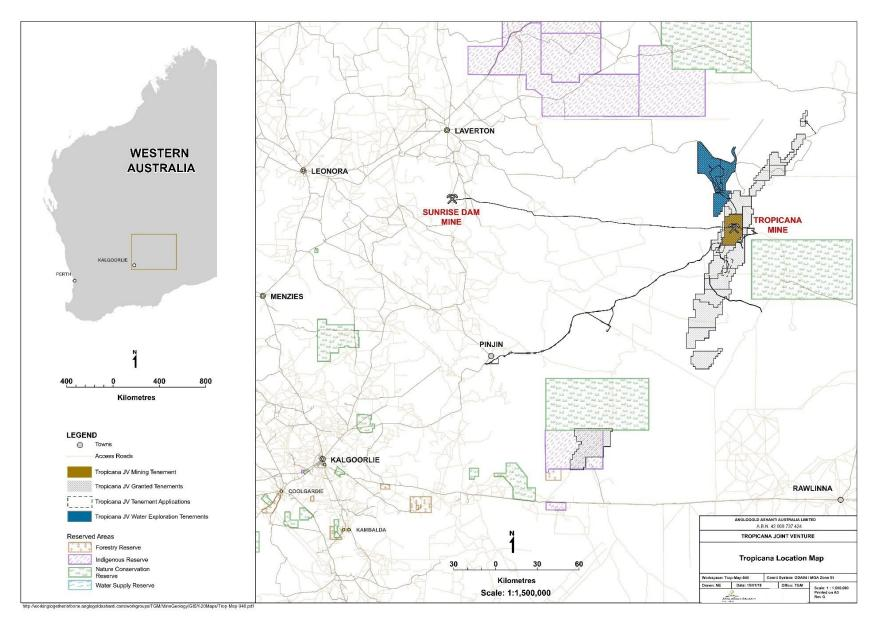


Figure 1: General Location of the Tropicana Gold Mine



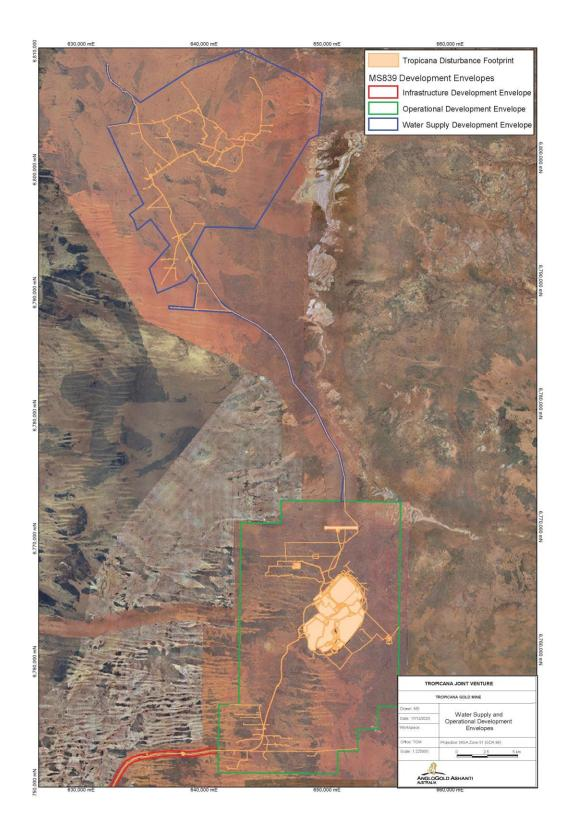


Figure 2: Water Supply and Operational Development Envelopes



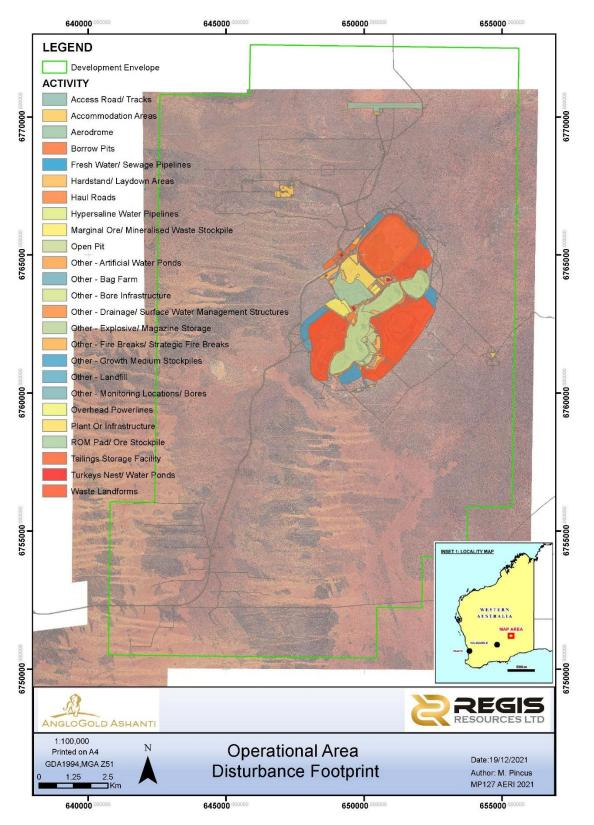


Figure 3: Operational Area Disturbance Footprint





Figure 4: MS839 Groundwater Monitoring Bore Locations






Figure 5: Storm Water Monitoring Locations



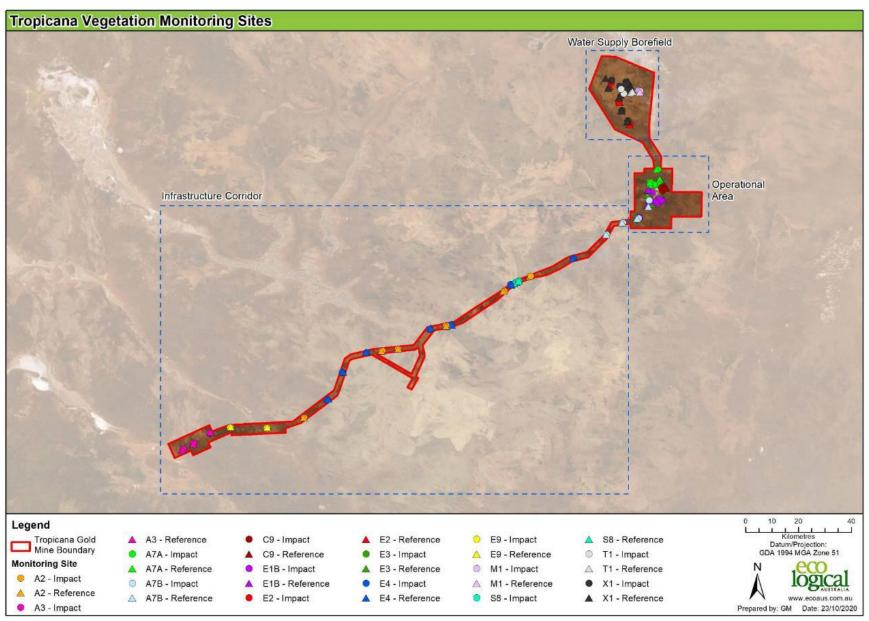


Figure 6: Vegetation condition monitoring quadrat locations (2021)

Tropicana Gold Mine



Annual Compliance Assessment Report

SITE PHOTOGRAPHS



Plate 1: Photo monitoring of TSF artificial water sources [TSF ART 6] - Perentie (November 2020)



Plate 2: Photo monitoring of TSF artificial water sources [TSF ART 5] – Wedge Tailed Eagles (November 2020)





Plate 3: Photo monitoring of TSF artificial water sources [TSF ART 7] – Emus (July 2021)



APPENDICES



Appendix A – Statement of Compliance and Audit Table

Statement of Compliance

1. Proposal and Proponent Details

Proposal Title	TROPICANA GOLD PROJECT, SHIRE OF MENZIES, SHIRE OF LAVERTON AND THE CITY OF KALGOORLIE – BOULDER
Statement Number	839
Proponent Name	Tropicana Joint Venture (AngloGold Ashanti Australia Limited and Independence Group NL)
Proponent's Australian Company Number (where relevant)	

2. Statement of Compliance Details

Reporting Period	24/09/20 to 23/09/21
------------------	----------------------

Implementation pha	se(s) during reporting	g period (please tic	k √ rel	evant phase(s))
Pre-construction	Construction	Operation	1	Decommissioning

Audit Table for Statement addressed in this Statement of
Compliance is provided at Attachment:2

An audit table for the Statement addressed in this Statement of Compliance must be provided as Attachment 2 to this Statement of Compliance. The audit table must be prepared and maintained in accordance with the Department of Water and Environmental Regulation (DWER) *Post Assessment Guideline for Preparing an Audit Table*, as amended from time to time. The 'Status Column' of the audit table must accurately describe the compliance status of each implementation condition and/or procedure for the reporting period of this Statement of Compliance. The terms that may be used by the proponent in the 'Status Column' of the audit table are limited to the Compliance Status Terms listed and defined in Table 1 of Attachment 1.

Were all implementation conditions an within the reporting period? (please tick	d/or procedures of the Statement complied ✓ the appropriate box)	with
No (please proceed to Section 3)	Yes (please proceed to Section 4)	~

3. Details of Non-compliance(s) and/or Potential Non-compliance(s)

The information required Section 3 must be provided for each non-compliance or potential non-compliance identified during the reporting period covered by this Statement of Compliance.

Non-compliance/potential non-compliance 3-1

Was the	implementation condition or procedure non-compliant o	r potentially non-compliant?
On what	date(s) did the non-compliance or potential non-complia	ance occur (if applicable)?
Was this	non-compliance or potential non-compliance reported t	o the Chief Executive Officer,
DWER?		

What is the precise location where the non-compliance or potential non-compliance occurred (if applicable)? (please provide this information as a map or GIS co-ordinates)

What was the cause(s) of the non-compliance or potential non-compliance?

What remedial and/or corrective action(s), if any, were taken or are proposed to be taken in response to the non-compliance or potential non-compliance?

What measures, if any, were in place to prevent the non-compliance or potential non-compliance before it occurred? What, if any, amendments have been made to those measures to prevent re-occurrence?

Please provide information/documentation collected and recorded in relation to this implementation condition or procedure:

- in the reporting period addressed in this Statement of Compliance; and
- as outlined in the approved Compliance Assessment Plan for the Statement addressed in this Statement of Compliance.

(the above information may be provided as an attachment to this Statement of Compliance)

For additional non-compliance or potential non-compliance, please duplicate this page as required.

Each page (including Attachment 2) must be initialed by the person who signs Section 4 of this Statement of Compliance. INITIALS:

4. Proponent Declaration

STEPHEN CERKING - GENERM MANAGER ... (full name and position title) declare that I am authorised on behalf of ANCLO GOLD ANTANT (being the person responsible for the proposal) to submit this form and that the information contained in this form is true and not misleading.

Date: 21/12/2021 Signature:....

Please note that:

- it is an offence under section 112 of the Environmental Protection Act 1986 for a person to give or cause to be given information that to his knowledge is false or misleading in a material particular, and
- . the Chief Executive Officer of the DWER has powers under section 47(2) of the Environmental Protection Act 1986 to require reports and information about implementation of the proposal to which the statement relates and compliance with the implementation conditions.

5. Submission of Statement of Compliance

One hard copy and one electronic copy (preferably PDF on CD or thumb drive) of the Statement of Compliance are required to be submitted to the Chief Executive Officer, DWER, marked to the attention of Manager, Compliance (Ministerial Statements).

Please note, the DWER has adopted a procedure of providing written acknowledgment of receipt of all Statements of Compliance submitted by the proponent, however, the DWER does not approve Statements of Compliance.

6. Contact Information

Queries regarding Statements of Compliance, or other issues of compliance relevant to a Statement may be directed to Compliance (Ministerial Statements), DWER:

Manager, Compliance (Ministerial Statements)

Department of Water and Environmental Regulation

Postal Address:	Locked Bag 10 Joondalup DC WA 6919
Phone:	(08) 6364 7000
Email:	compliance@dwer.wa.gov.au

7. Post Assessment Guidelines and Forms

Post assessment documents can be found at www.epa.wa.gov.au

Each page (including Attachment 2) must be initialed by the person who signs Section 4 of this Statement of Compliance. INITIALS: SP

ATTACHMENT 1

Table 1	Compliance	Status	Terms
---------	------------	--------	-------

Compliance Status Terms	Abbrev	Definition	Notes		
Compliant	С	Implementation of the proposal has been carried out in accordance with the requirements of the audit element.	 This term applies to audit elements with: ongoing requirements that have been met during the reporting period; and requirements with a finite period of application that have been met during the reporting period, but whose status has not yet been classified as 'completed'. 		
Completed	CLD	A requirement with a finite period of application has been satisfactorily completed.	 This term may only be used where: audit elements have a finite period of application (e.g. construction activities, development of a document); the action has been satisfactorily completed; and the DWER has provided written acceptance of 'completed' status for the audit element. 		
Not required NR at this stage		The requirements of the audit element were not triggered during the reporting period.	This should be consistent with the 'Phase' column of the audit table.		
Potentially Non-compliant	PNC	Possible or likely failure to meet the requirements of the audit element.	This term may apply where during the reporting period the proponent has identified a potential non-compliance and has not yet finalized its investigations to determine whether non-compliance has occurred.		
Non-compliant	NC	Implementation of the proposal has not been carried out in accordance with the requirements of the audit element.	This term applies where the requirements of the audit element are not "complete" have not been met during the reporting period.		
In Process	IP	Where an audit element requires a management or monitoring plan be submitted to the DWER or another government agency for approval, that submission has been made and no further information or changes have been requested by the DWER or the other government agency and assessment by the DWER or other government agency for approval is still pending.	The term 'In Process' may not be used for any purpose other than that stated in the Definition Column. The term 'In Process' may not be used to describe the compliance status of an implementation condition and/or procedure that requires implementation throughout the life of the project (e.g. implementation of a management plan).		

Each page (including Attachment 2) must be initialed by the person who signs Section 4 of this Statement of Compliance.



GOVERNMENT OF WESTERN AUSTRALIA

ATTACHMENT 2: AUDIT TABLE

Proposal Implementation Monitoring Section

PROJECT: Tropicana Gold Project, Shire of Menzies, Shire of Laverton and the City of Kalgoorlie-Boulder

Note:

- Phases that apply in this table = Pre-Construction, Construction, Operation, Decommissioning, Overall (several phases)
- This audit table is a summary and timetable of conditions and commitments applying to this project. Refer to the Minister's Statement for full detail/precise wording of individual elements.
- Code prefixes: M = Minister's condition; P = Proponent's commitment; A = Audit specification; N = Procedure. ٠
- Any elements with status = "Audited by proponent only" are legally binding but are not required to be addressed specifically in compliance reports, if complied with. ٠
- Acronyms list: Minister for the Environment Minister for Environment; Chief Executive Officer CEO of the OEPA; Department of Environment DoE (now DEC Dept of Environment and Conservation); Department of Water and Environmental Regulation -DWER; Evaluation Division - Part IV; Pollution Prevention Division - Part V; Waste Management Division - WMD; Department of Conservation and Land Management - CALM; Department of Minerals and Energy - DME; Environmental Protection Authority -EPA; Health Department of WA - HDWA; Water and Rivers Commission - WRC; Bush Fires Board - BFB.

Audit Code	Subject	Action	How	Evidence	Satisfy	Advice	Phase	When	Status 2021	Comment
839:M1.1	Proposal Implementation	The proponent shall implement the proposal as assessed by the Environmental Protection Authority and described in Schedule 1 of this statement subject to the condition and procedures of this statement.	As per Schedule 1, Statement 839	Compliance Report	Minister for Environment		Overall	Ongoing	Compliant	Activities undertaken during the reporting period were compliant with Schedule 1 of the Ministerial Statement.
839:M2.1	Proponent Nomination and Contact Details	The proponent for the time being nominated by the Minister for Environment under sections 38(6) or 38(7) of the <i>Environmental Protection Act 1986</i> is responsible for the implementation of the proposal.	Notify in writing a letter that provides details of the name and address of the new proponent	Letter applying for a transfer of proponent and a copy of the Statement endorsed by the proposed replacement proponent	Minister for Environment		Overall	Ongoing	Compliant	The nominated proponents for the Project changed during the reporting period (as of 31 May 2021), with AFB Resources Pty Ltd (a wholly-owned subsidiary of Regis Resources Limited) acquiring the IGO 30% stake and AngloGold Ashanti Australia Ltd maintaining 70% and manager status.
839:M2.2	Proponent Nomination and Contact Details	The proponent shall notify the Chief Executive Officer of the Office of the Environmental Protection Authority of any change of the name and address of the proponent for the serving of notices or other correspondence within 30 days of such change	Notify in writing a letter that provides details of the name and address of the new proponent		CEO		Overall	Within 30 days of such change	Compliant	During the reporting period the change of proponent notification was submitted to DWER on 8 June 2021.
839:M3.1	Time Limit of Authorisation	The authorisation to implement the proposal provided for in this statement shall lapse and be void five years after the date of this statement if the proposal to which this statement relates is not substantially commenced	Notify in Writing	Letter of notification	CEO		Overall	Before the 23 September 2015	Completed	Assessed as 'Completed' by DWER Desktop Audit Report September 2017 (CA03-2013-0078).
839:M3.2	Time Limit of Authorisation	The proponent shall provide the Chief Executive Officer of the Office of the Environmental Protection Authority with written evidence which demonstrates that the proposal has substantially commenced on or before the expiration of five years from the date of this statement	Notify in Writing	Letter of notification.	CEO		Overall	Before the 23 September 2015	Completed	Assessed as 'Completed' by DWER Desktop Audit Report September 2017 (CA03-2013-0078).



GOVERNMENT OF WESTERN AUSTRALIA

ATTACHMENT 2: AUDIT TABLE

Audit Code	Subject	Action	How	Evidence	Satisfy	Advice	Phase	When	Status 2021	Comment
839:M4.1	Compliance Reporting	The proponent shall prepare and maintain a Compliance Assessment Plan (CAP) to the satisfaction of the Chief Executive Officer of the Office of the Environmental Protection Authority	Correspondence with the OEPA Preparation of a CAP and an audit table in compliance with the requirements of the OEPA.	Approved CAP A completed and approved Audit Table (this document). Compliance Report	CEO		Overall	Ongoing	Compliant	CAP was prepared and submitted on 13 Dec 2010. No updates have been made during the reporting period. Correspondence from General Manager OEPA on 14 February 2011 indicates OEPA is satisfied that the CAP addresses Condition M4.1.
839:M4.2	Compliance Reporting	The proponent shall submit to the Chief Executive Officer of the Office of the Environmental Protection Authority, the CAP required by condition 4-1 at least 6 months prior to the first compliance report required by condition 4-6, or prior to ground disturbing activity, whichever is sooner. The CAP shall indicate: 1. the frequency of compliance reporting; 2. the approach and timing of compliance assessments; 3. the retention of compliance assessments; 4. the method of reporting of potential non- compliances and corrective actions taken; 5. the table of contents of compliance reports; and 6. public availability of compliance reports.	The CAP shall indicate: 1. the frequency of compliance reporting; 2. the approach and timing of compliance assessments; 3. the retention of compliance assessments; 4. reporting of potential non- compliances and corrective actions taken; 5. the table of contents of compliance reports; and 6. public availability of compliance reports.	Approved CAP Correspondence with OEPA	CEO		Pre- construction	By 24 June 2011 or prior to ground disturbing activities, whichever is sooner	Completed	Assessed as 'Completed' by DWER Desktop Audit Report September 2017 (CA03-2013- 0078). OEPA confirmed the CAP submitted on 13 December 2010 meets the requirements of M4.2 in a letter dated 14 February 2011 (A366869).
839:M4.3	Compliance Reporting	The proponent shall assess compliance with conditions in accordance with the CAP required by condition 4-1.	As specified in CAP	Overview provided in Compliance Report	Minister for Environment		Overall	Compliance Report – Annually by 24 December	Compliant	CAR prepared as per CAP and submitted prior to 24 December 2021 as required.
839:M4.4	Compliance Reporting	The proponent shall retain reports of all compliance assessments described in the CAP required by condition 4-1 and shall make those reports available when requested by the Chief Executive Officer of the Office of the Environmental Protection Authority.	Records and reports will be maintained in accordance with the Proponent's document management system requirements so that they can be retrieved if requested.	Availability at the request of the CEO	CEO		Overall	When requested by the CEO	Compliant	The CAP was submitted to the OEPA on 13 December 2010 and was approved by the OEPA on 14 February 2011. A CAR has been prepared annually since 2011. The 2021 CAR has been submitted prior to 24 December as required. All records and reports are maintained in the AGAA document management system.
839:M4.5	Compliance Reporting	The proponent shall advise the Chief Executive Officer of the Office of the Environmental Protection Authority of any potential non- compliance within seven days of that non- compliance being known.	Notify in writing	Correspondence to CEO of OEPA	CEO		Overall	Within 7 days of non-compliance being known	Compliant	No non-compliances, which were required to be reported to the DWER in accordance with Condition 4.5, were observed during the reporting period.
839:M4.6	Compliance Reporting	The proponent shall submit to the Chief Executive Officer of the Office of the Environmental Protection Authority the first CAR fifteen months from the date of issue of this Statement addressing the twelve month period from the date of issue of this Statement and then annually from the date of submission of the first CAR. The CAR shall: 1. be endorsed by the proponent's Chief Executive Officer or a person delegated to sign on the Chief Executive Officer's behalf; 2. include a statement as to whether the proponent has complied with the conditions; 3. identify all potential non-compliances and describe corrective and preventative actions taken; 4. be made publicly available in accordance with the approved compliance assessment plan; and 5. indicate any proposed changes to the CAP required by condition 4-1.	In accordance with CAP	 Endorsement in Compliance Report. Compliance Report. Uploaded on to proponent's website and copies sent to DEC Library and PIMB (OEPA). 	CEO		Overall	The First CAR submitted due by 24 December 2011. Then annually by 24 December	Compliant	The 2021 CAR will be the eleventh annual CAR prepared in accordance with the CAP and has been submitted prior to 24 December as required. Following acceptance of the 2021 CAR by the DWER, the report will be made publicly available on the Tropicana JV website (www.tropicanajv.com.au).



GOVERNMENT OF WESTERN AUSTRALIA

ATTACHMENT 2: AUDIT TABLE

Audit Code	Subject	Action	How	Evidence	Satisfy	Advice	Phase	When	Status 2021
839:M5.1	Flora and Vegetation	The proponent shall ensure that there is no loss of plants of Declared Rare Flora species due to construction or operational activities unless otherwise approved.	Implementation and internal audit of DRF management strategies in Section 13 of the Threatened Species and Community Management Strategy (TS&CMS). Implementation and internal audit of Environmental Monitoring Strategy Application for Licence to Take DRF (Regulation 17) where applicable	Species location records, design/location records and any incident reports/logs in monitoring report and summary in Compliance Report Approvals for license to take DRF	Minister for Environment		Overall	Ongoing	Complian
839:M5.2	Flora and Vegetation	The proponent shall undertake monitoring of the condition and abundance of vegetation and flora at reference and potential impact sites in accordance with the "Tropicana Gold Project Environmental Monitoring Strategy, Version: 1.0, Author: B Bastow, Issue Date: 18 February 2010" or subsequent revisions approved by the Chief Executive Officer of the Office of the Environmental Protection Authority. This monitoring is to be carried out to the requirements of the Chief Executive Officer of the Office of the Environmental Protection Authority on advice of the Department of Environment and Conservation.	Implementation and internal audit of Environmental Monitoring Strategy Correspondence with OEPA (revisions) and DEC	Monitoring report included in Project Annual Environmental Report (AER) and summary in Compliance Report. Monitoring Records Maps and Photos Correspondence with OEPA (revisions) and DEC	CEO	DEC	Overall	Ongoing	Complian
839:M5.3	Flora and Vegetation	Should the potential impact sites show a 25 per cent (or greater) decline in cover or productivity as compared to the reference sites, the proponent shall provide a report to the Chief Executive Officer of the Office of the Environmental Protection Authority within 21 days of the decline being identified which: 1. describes the decline; 2. provides information which allows determination of the likely root cause of the decline; and 3. if likely to be caused by activities undertaken in implementing the proposal, states the actions and associated timelines proposed to remediate the decline.	Internal audit of monitoring records and analysis of monitoring data Notify in writing	Monitoring Records Report outlining decline, potential causes and corrective actions taken Report to CEO of OEPA	CEO		Overall	Within 21 days of the decline being identified	Complian
839:M5.4	Flora and Vegetation	The proponent shall, on approval of the Chief Executive Officer of the Office of the Environmental Protection Authority, implement the actions identified in 5-3 (3) and continue to implement such actions until the Chief Executive Officer of the Office of the Environmental Protection Authority determines that the remedial actions may cease.	Implement the actions identified in 5-3 (3)	Correspondence with the OEPA	CEO		Overall	On approval of the CEO	Not required a this stage

S	Comment
ant	There is currently no known Declared Rare Flora (DRF) species located within the TGM Project area. <i>Conospermum toddii</i> (Victoria Desert Smokebush) was identified within operational area and infrastructure corridor in the baseline surveys and was classified as DRF. Since the baseline surveys, the conservation status of <i>Conospermum toddii</i> remains classified as a Priority 4.
ant	The annual vegetation monitoring program was conducted during September 2021. A brief overview of the report findings is provided in the 2021 CAR. A copy of the 2021 Vegetation Monitoring Report is provided as Appendix H.
ant	The annual vegetation monitoring was conducted during September 2021 and a final report received on 10 December 2021 (Appendix H). A brief overview of the report findings is provided in Section 4 of the 2021 CAR. The 2021 monitoring program identified eleven (11) paired monitoring locations where the impact site showed a 25% decline in cover as compared to the reference site. All changes that exceeded the 25% decline in cover threshold were assessed to be due to natural processes and not due to operational activities. The primary driver of variation in the impact and reference sites were fire events affecting overall foliar cover and the natural growth of vegetation since the baseline was established. A report was provided to DWER on the 20 th December 2021 in accordance with the requirements of Condition 5-3.
l at ge	Declines in vegetation cover were not related to mining activities, no actions are required to be implemented.



GOVERNMENT OF WESTERN AUSTRALIA

ATTACHMENT 2: AUDIT TABLE

Audit Code	Subject	Action	How	Evidence	Satisfy	Advice	Phase	When	Status 2021
839:M5.5	Flora and Vegetation	The proponent shall make the Environmental Monitoring Strategy referred to in 5-2 publicly available in a manner approved by the Chief Executive Officer of the Office of the Environmental Protection Authority.	 In accordance with Proposal Implementation Monitoring Section – Fact Sheet 1 – Draft Making Documents Publicly Available, unless otherwise instructed by the CEO; Adherence to a condition in a Statement requiring public availability of documents must occur within 14 days of submission of the documents to the CEO; and 14 days from the date of making documents publicly available, proponents shall provide evidence to the CEO to confirm that advertising or lodgement on website has been completed. 	Document available on website (and letter to CEO to confirm) Copy of Document to DEC Library and PIMB (OEPA)	CEO		Overall	Ongoing and within 14 days of submission and approval of any revisions	Complian

s	Comment
ant	The Environmental Monitoring strategy is available on the Tropicana JV website (www.tropicanajv.com.au/sustainability/document library).



ATTACHMENT 2: AUDIT TABLE

Audit Code	Subject	Action	How	Evidence	Satisfy	Advice	Phase	When	Status 2021	Comment
839:M6.1	Threatened Species	The proponent shall implement the "Tropicana Gold Project Threatened Species and Communities Management Strategy (TS, Version 2.0, Author: B Bastow, Issue Date: July 2009", or subsequent revisions approved by the Chief Executive Officer of the Office of the Environmental Protection Authority. The objective of this strategy is to minimise adverse impacts to conservation significant species and communities.	Implementation and internal audit of DRF management strategies in Section 13 of the Threatened Species and Community Management Strategy (TS&CMS). Internal Audit Correspondence with OEPA (revisions)	Monitoring report included in Project Annual Environmental Report (AER) and summary in Compliance Report. Electronic Species location records Design/location records Site inductions Maps and Photos	CEO		Overall	Ongoing	Compliant	The Threatened Species and Communities Management Strategy (TSCMS) was updated during 2014 and approved by the then DPaW on 30 December 2014. In accordance with Condition 6.2, the Threatened Species and Communities Management Strategy was reviewed in 2017. An updated version was submitted to the Department of Biodiversity Conservation and Attractions (DBCA) in December 2017. Feedback was received from DBCA in 2018. Engagement with DWER in December 2019 has recommended that the TSCMS be aligned to the structure of a contemporary Management Plan as per EPA Guidance April 2018. An updated final TSCMS is being submitted to DWER in December 2021. An internal compliance audit against the updated Threatened Species and Communities Management Strategy requirements has been conducted (Appendix F). Internal ground disturbance permits (GDP) are issued prior to any clearing activities. Examples of GDPs approved during the reporting period are provided in Appendix G.
839:M6.2	Threatened Species	The proponent shall review and revise the Tropicana Gold Project Threatened Species and Communities Management Strategy referred to in 6-1, in consultation with the Department of Environment and Conservation, every three years to ensure that the mitigation and management techniques remain valid and incorporate any relevant new research.	Formal review by specialist advisers and DEC	Correspondence with DEC Revised Strategy Research records	Minister for Environment	DEC	Overall	Review and revise every 3 years with the first review due 24 September 2013.	Compliant	The Threatened Species and Communities Management Strategy was reviewed in 2017. An updated version was submitted to the Department of Biodiversity Conservation and Attractions (DBCA) in December 2017. Feedback was received from DBCA in 2018. Engagement with DWER in December 2019 recommended that the TSCMS be aligned to the structure of a contemporary Management Plan as per EPA Guidance April 2018. An updated final TSCMS is being submitted to DWER in December 2021. The final version will be uploaded to the Tropicana JV website.



GOVERNMENT OF WESTERN AUSTRALIA

ATTACHMENT 2: AUDIT TABLE

Audit Code	Subject	Action	How	Evidence	Satisfy	Advice	Phase	When	Status 2021
839:M6.3	Threatened Species	The proponent shall make the Tropicana Gold Project Threatened Species and Communities Management Strategy referred to in 6-1 publicly available in a manner approved by the Chief Executive Officer of the Office of the Environmental Protection Authority.	 In accordance with Proposal Implementation Monitoring Section Fact Sheet 1 – Draft - Making Documents Publicly Available, unless otherwise instructed by the CEO; Adherence to a condition in a Statement requiring public availability of documents must occur within 14 days of submission of the documents to the CEO; and 14 days from the date of making documents publicly available, proponents shall provide evidence to the CEO to confirm that advertising or lodgement on website has been completed. 	Document available on website (and letter to CEO to confirm) Copy of Document to DEC Library and PIMB (OEPA)	CEO		Overall	Ongoing and within 14 days of submission and approval of revision	Complian

S	Comment					
ant	The most up to date version of the Threatened Species and Communities Management Strategy is available on the Tropicana JV website (www.tropicanajv.com.au).					



GOVERNMENT OF WESTERN AUSTRALIA

ATTACHMENT 2: AUDIT TABLE

Audit Code	Subject	Action	How	Evidence	Satisfy	Advice	Phase	When	Status 2021	
839:M7.1	Trapped Fauna	The proponent shall ensure that open trenches associated with construction of the water pipeline and the communications link are cleared of trapped fauna by fauna-rescue personnel at least twice daily. Details of all fauna recovered shall be recorded. The first daily clearing shall take place no later than three hours after sunrise and shall be repeated between the hours of 3:00 pm and 6:00 pm. The open trenches shall also be cleared, and fauna details recorded, by fauna-rescue personnel no more than one hour prior to backfilling of trenches. Note: "fauna-rescue personnel" means an employee of the proponent whose responsibility it is to walk the open trench to recover and record fauna found within the trench.	Internal audit of trench inspection records and procedures	Trench Inspection Fauna Report Trench inspection records Backfilling records Fauna removal and relocation records Fauna injury/mortality records Correspondence with the DEC	Minister for Environment		Construction	Duration of pipeline construction Trench inspection fauna report will be submitted no later than 21 day from the cessation of construction	Complete	A: R
839:M7.2	Trapped Fauna	 The fauna-rescue personnel shall be trained in the following, through a program that meets the requirements of the Chief Executive Officer of the Office of the Environmental Protection Authority: 1. Fauna identification, capture and handling (including venomous snakes); 2. Identification of tracks, scats, burrows and nests of conservation-significant species; 3. Fauna vouchering (of deceased animals); 4. Assessing injured fauna for suitability for release, rehabilitation or euthanasia; 5. Familiarity with the ecology of the species which may be encountered in order to be able to appropriately translocate fauna encountered; and 6. Performing euthanasia. 	Training program approved by CEO of OEPA Internal audit of training records	Training Program records Correspondence with the OEPA	CEO		Construction	Program approved prior to the commencement of pipeline construction	Complete	A: R
839:M7.3	Trapped Fauna	Open trench lengths shall not exceed a length capable of being inspected and cleared by the fauna-clearing personnel within the required times as set out in condition 7-1.	Internal audit of inspection records Appropriate planning of pipeline construction	Trench Inspection Fauna Report Trench inspection records	Minister for Environment		Construction	During pipeline construction	Complete	A: R
839:M7.4	Trapped Fauna	Ramps providing egress points and/or fauna refuges providing suitable shelter from the sun and predators for trapped fauna are to be placed in the trench at intervals not exceeding 50 meters.	Internal audit of inspection records and design drawings	Trench Inspection Fauna Report Trench inspection records Backfilling records Photographs	Minister for Environment		Construction	During pipeline construction	Complete	A: R
839:M7.5	Trapped Fauna	The proponent shall produce a report on fauna management within the water pipeline lateral easement and communication corridor at the completion of pipeline and communication link construction. The report shall include the following:	1. As per PIMB fact sheet 1 Making documents publicly available. Preparation of report as per criteria following finalisation of pipeline	Trench Inspection Fauna Report Document available on website (and letter to CEO to confirm)	CEO		Overall	Trench inspection fauna report will be submitted no later than 21 days after the completion of	Complete	A: R(

Comment							
Assessed as 'Completed' by DWER Desktop Audit Report September 2017 (CA03-2013-0078).							
Assessed as 'Completed' by DWER Desktop Audit Report September 2017 (CA03-2013-0078).							
Assessed as 'Completed' by DWER Desktop Audit Report September 2017 (CA03-2013-0078).							
Assessed as 'Completed' by DWER Desktop Audit Report September 2017 (CA03-2013-0078).							
Assessed as 'Completed' by DWER Desktop Audit Report September 2017 (CA03-2013-0078).							



GOVERNMENT OF WESTERN AUSTRALIA

ATTACHMENT 2: AUDIT TABLE

Proposal Implementation Monitoring Section PROJECT: Tropicana Gold Project, Shire of Menzies, Shire of Laverton and the City of Kalgoorlie-Boulder

Audit Code	Subject	Action	How	Evidence	Satisfy	Advice	Phase	When	Status 2021	
		 details of all fauna inspections; the number of fauna cleared from trenches; fauna mortalities; and all actions taken. The report shall be provided to the Chief Executive Officer of the Office of the Environmental Protection Authority no later than 21 days after the completion of pipeline installation, and shall be made publicly available in a manner approved by the Chief Executive Officer of the Office of the Environmental Protection Authority	installation and submit to OEPA within 21 days. Report published in a manner approved by CEO of OEPA	Copy of Document to DEC Library and PIMB (OEPA)				pipeline installation		

Comment



GOVERNMENT OF WESTERN AUSTRALIA

ATTACHMENT 2: AUDIT TABLE

Proposal Implementation Monitoring Section PROJECT: Tropicana Gold Project, Shire of Menzies, Shire of Laverton and the City of Kalgoorlie-Boulder

Audit Code	Subject	Action	How	Evidence	Satisfy	Advice	Phase	When	Status 2021	
839:M8.1	Groundwater and Surface Water Quality	The proponent shall ensure that run-off and/or seepage from the tailings storage facility and waste material landforms does not impact the quality of surface water or groundwater within or adjacent to the proposal area to exceed the trigger values for a slightly to moderately disturbed ecosystem provided for in Table 3.4.2 of Chapter 3 of the Australian and New Zealand Environment and Conservation Council and Agriculture and Resource Management Council of Australia and New Zealand 2000, <i>Australian Water Quality Guidelines for</i> <i>Fresh and Marine Waters</i> and its updates, taking into consideration natural background water quality	Internal audit of water monitoring results against table 3.4.2 of Chapter 3 of Australian Water Quality Guidelines for Fresh and Marine Waters (2000) as updated	Monitoring Report included in Project AER and summary included as part of the Compliance Report	Minister for Environment		Overall	Ongoing	Compliant	
										F
										t t

Comment

Groundwater monitoring bores around the TSF and waste landforms have been sampled throughout the reporting period. Review and analysis of the groundwater monitoring results identifies minor and localised variations to the baseline values however, there is no observed detrimental impact to the receiving environment. As noted in the EPA Report 1361, there is limited beneficial users of groundwater in the vicinity of the Project. The detailed review is provided in Appendix C.

The objective of Condition 8-1, as per EPA Report 1361, "to ensure that any discharge of water from the TSF and waste material landforms is monitored, managed and treated if necessary, to ensure that surface and groundwater quality are maintained" is being achieved:

- Monitored AGAA undertakes a comprehensive groundwater monitoring programme to enable identification of potential impacts to groundwater quality (Appendix C).
- Managed AGAA have implemented a TSF seepage recovery borefield to mitigate any impacts to the groundwater regime.
- Treated seepage abstraction by the recovery borefield facilitates the removal of potential contaminates from the groundwater environment. Abstracted groundwater is returned to the Raw Water Pond for use in the Processing Plant.

Variation of groundwater monitoring results against baseline values is consistent with results for 2016, 2017, 2018, 2019 and 2020. This variation in groundwater quality was considered by the OEPA following correspondence between AGAA and the OEPA in January and March 2017. The OEPA concluded that AGAA remained in compliance with Condition 8-1 (OEPA Ref: 2015-1482376198617).

For an update on the TSF Seepage Mitigation Project, please refer to Section 4.2 of the 2021 CAR.

Opportunistic stormwater (surface water) monitoring has been conducted following rainfall events greater than 20 mm in 24 hours (Appendix D). Sampling of stormwater runoff is undertaken at set monitoring locations within the disturbed footprint of the operational area



GOVERNMENT OF WESTERN AUSTRALIA

ATTACHMENT 2: AUDIT TABLE

Proposal Implementation Monitoring Section PROJECT: Tropicana Gold Project, Shire of Menzies, Shire of Laverton and the City of Kalgoorlie-Boulder

Audit Code	Subject	Action	How	Evidence	Satisfy	Advice	Phase	When	Status 2021	
839:M8.2	Groundwater and Surface Water Quality	The proponent shall monitor the quality of surface water and groundwater upstream and downstream of the tailings storage facility and waste material landforms to ensure that the requirements of condition 8-1 are met. This monitoring is to be carried out using methods consistent with Australian and New Zealand Environment and Conservation Council and Agriculture and Resource Management Council of Australia and New Zealand 2000, <i>Australian Guidelines for Water Quality</i> <i>Monitoring and Reporting</i> (and its updates) and to the satisfaction of the Chief Executive Officer of the Office of the Environmental Protection Authority.	Implementation of Environmental Monitoring Strategy Internal audit of water monitoring methodology against Australian Guidelines for Water Quality Monitoring and Reporting (2000) and its updates	Monitoring report included in Project AER and Summary included in Compliance Report	CEO		Overall	Ongoing	Compliant	() r () f t f
839:M8.3	Groundwater and Surface Water Quality	The proponent shall commence the water quality monitoring required by 8-2 before ground disturbing activities in order to collect baseline data	Implementation of Environmental Monitoring Strategy Internal audit of groundwater and surface water monitoring program	Monitoring report included in Project AER and Summary included in Compliance Report	CEO		Pre- construction	Before ground disturbing activities.	Compliant / Completed	
839:M8.4	Groundwater and Surface Water Quality	The proponent shall submit annually the results of monitoring required by condition 8-2 to the Chief Executive Officer of the Office of the Environmental Protection Authority	Written submission of results within the annual compliance reports	Correspondence with OEPA Monitoring report included in Project AER and Summary included in Compliance Report	CEO		Overall	Compliance Report – Annually by 24 December	Compliant	/ t
839:M8.5	Groundwater and Surface Water Quality	In the event that monitoring required by condition 8-2 indicates that the requirements of condition 8-1 are not being met, the proponent shall: 1. report such findings to the Chief Executive Officer of the Office of the Environmental Protection Authority within 21 days of the decline in water quality being identified; 2. provide evidence which allows determination of the root cause of the decline in water quality; and 3. if determined to be a result of activities undertaken in implementing the proposal, state the actions and associated timelines proposed to be taken to remediate the water quality.	Preparation of report as per criteria and submit to OEPA within 21 days. Internal review of monitoring results against criteria outlined in condition 8.1	Report outlining the water quality change, potential causes and corrective actions taken	CEO		Overall	No later than 21 days of the decline in water quality being identified.	Not Required	

Comment

Groundwater monitoring bores around the TSF and waste landforms have been sampled throughout the reporting period (Appendix C).

Opportunistic Stormwater (surface water) monitoring has been conducted following rainfall events greater than 20 mm in 24 hours (Appendix D).

An internal audit of the monitoring methodology against the Australian Guidelines for Water Quality Monitoring and Reporting (2000) was undertaken (Appendix E).

Following review of the 2013 TGM CAR the OEPA advised in a letter dated 5 June 2014 (OEPA Ref CA01-2013-0078/2014-0000827594) that AGAA was compliant with MS839 Condition 8.3.

As the collection of baseline data was a pre-construction phase activity and AGAA was assessed by the OEPA to be compliant with MS839 Condition 8.3 in 2014, AGAA considers the status of Condition 8.3 to be 'Completed'.

A summary of water monitoring results is provided in the 2021 CAR (Appendix C and Appendix D).

The requirements of Condition 8.1 have been met refer to Condition 8.1.

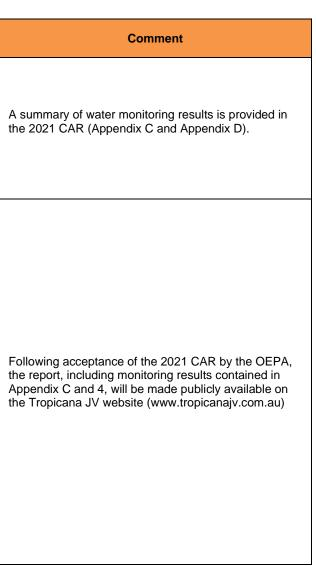


GOVERNMENT OF WESTERN AUSTRALIA

ATTACHMENT 2: AUDIT TABLE

Proposal Implementation Monitoring Section PROJECT: Tropicana Gold Project, Shire of Menzies, Shire of Laverton and the City of Kalgoorlie-Boulder

Audit Code	Subject	Action	How	Evidence	Satisfy	Advice	Phase	When	Status 2021	
839:M8.6	Groundwater and Surface Water Quality	The proponent shall, on approval of the Chief Executive Officer of the Office of the Environmental Protection Authority, implement the actions identified in 8-5 (3) and continue to implement such actions until the Chief Executive Officer of the Office of the Environmental Protection Authority determines that the remedial actions may cease.	Implement the actions identified in 8-5 (3)	Correspondence with OEPA	CEO		Overall	On approval of the CEO	Not Required	₽ tl
839:M8.7	Groundwater and Surface Water Quality	The proponent shall make the monitoring reports required by condition 8-2 publicly available in a manner approved by the Chief Executive Officer of the Office of the Environmental Protection Authority	 In accordance with Proposal Implementation Monitoring Section – Fact Sheet 1 – Draft - Making Documents Publicly Available, unless otherwise instructed by the CEO; Adherence to a condition in a Statement requiring public availability of documents must occur within 14 days of submission of the documents to the CEO; and 14 days from the date of making documents publicly available, proponents shall provide evidence to the CEO to confirm that advertising or lodgement on website has been completed. In accordance with CAP 	Document available on website (and letter to CEO to confirm) Copy of Document to DEC Library and PIMB (OEPA)	CEO		Overall	Within 14 days of submission	Compliant	F tł A tł





GOVERNMENT OF WESTERN AUSTRALIA

ATTACHMENT 2: AUDIT TABLE

Proposal Implementation Monitoring Section PROJECT: Tropicana Gold Project, Shire of Menzies, Shire of Laverton and the City of Kalgoorlie-Boulder

Audit Code	Subject	Action	How	Evidence	Satisfy	Advice	Phase	When	Status 2021	
839:M9.1	Rehabilitation	The proponent shall undertake progressive rehabilitation over the life of the proposal to achieve the following outcomes: 1. The waste material landforms and tailings storage facility shall be non-polluting and shall be constructed so that their stability, surface drainage, resistance to erosion and ability to support local native vegetation are similar to undisturbed natural analogue landforms as demonstrated by Ecosystem Function Analysis or other methodology acceptable to the Chief Executive Officer of the Office of the Environmental Protection Authority. 2. Waste material landforms, tailings storage facility and other areas disturbed through implementation of the proposal (excluding mine pits), shall be progressively rehabilitated with vegetation composed of native plant species of local provenance (defined as seed or plant material collected within the Great Victoria Desert Bioregions 1 and 2). 3. The percentage cover and species diversity of living self-sustaining native vegetation in all rehabilitation areas shall be comparable to that of undisturbed natural analogue sites as demonstrated by Ecosystem Function Analysis or other methodology acceptable to the Chief Executive Officer of the Office of the Environmental Protection Authority. 4. No new species of weeds (including both declared weeds and environmental weeds) shall establish in the area as a result of the implementation of the proposal. 5. The coverage of weeds (including both declared weeds and environmental weeds) within rehabilitated areas shall be no greater than the average of three reference sites on nearby land, with the reference sites to be chosen in consultation with the Department of Environment and Conservation. Note: The methodology for Ecosystem Function Analysis is set out in Tongway DJ and Hindley 2004 <i>LandsCAPe</i> <i>Function Analysis – Procedures for Monitoring and</i> <i>Assessing LandsCAPes</i> , Commonwealth Scientific and Industrial Research Organisation Sustainable Ecosystems, Canberra.	Implementation of Operational Management Strategy, Tailings Environmental Management Strategy and Conceptual Closure and Rehabilitation Management Strategy (and approved future revisions) Internal audit of rehabilitation and closure activities and records Correspondence with OEPA and DEC on Monitoring Strategy Analysis of monitoring data	Rehabilitation Records Annual Mine Plan Map and photos of rehabilitation Rehabilitation Monitoring Records	CEO	DEC	Overall	Ongoing	Compliant	
839:M9.2	Rehabilitation	Rehabilitation activities shall continue until such time as the requirements of condition 9-1 are met, and are demonstrated by inspections and reports to be met, for a minimum of five years following mine completion to the satisfaction of the Chief Executive Officer of the Office of the Environmental Protection Authority, on advice of the Department of Mines and Petroleum	Activities will continue until the M9.1 requirements are met for a minimum of 5 years Seek advice from DMP following mine completion.	Rehabilitation records Rehabilitation Monitoring Records Correspondence with OEPA and DMP	CEO	DMP	Overall	Ongoing until the requirements of M9-1 are met for a minimum of 5 years	Compliant	

Comment

A total of 110.19 ha of rehabilitation has been completed to date.

During the reporting period, primary rehabilitation earthworks were completed on a section of the LWE waste landform. Primary earthworks were undertaken over an approximately 15 ha area to construct waste landform batter slopes at 15° as per the TGM waste landform rehabilitation design. An update on rehabilitation activities undertaken during the reporting period is provided in Appendix B.

As progressive rehabilitation of waste landforms has only recently commenced at TGM and rehabilitation of the TSF has not yet been undertaken, there is no requirement to monitor the rehabilitation success on these landforms at this time.

The TGM Mine Closure Plan was revised and updated in 2016/2017 in accordance with the 'Guidelines for Preparing Mines Closure Plans' (May 2015) and submitted to DMIRS in February 2017. The 2017 TGM Mine Closure Plan has since been accepted by DMIRS on 11 October 2018, with the next revision due in 2022.

AGAA has not yet commenced formal rehabilitation monitoring due to the minimal progressive rehabilitation completed during the life of mine to date and the need to conduct further research to determine the most appropriate methodology to monitor rehabilitation success at TGM. Preliminary reference sites have been established at TGM to assist in planning species for rehabilitation programs, defining potential realistic targets for completion criteria and future assessments of rehabilitation areas.

Rehabilitation activities will be conducted progressively as and when areas become available.

As progressive rehabilitation of waste landforms has only recently commenced at TGM and rehabilitation of the TSF has not yet been undertaken, there was no requirement to monitor the rehabilitation success on these landforms during the reporting period.



WESTERN AUSTRALIA

ATTACHMENT 2: AUDIT TABLE

Proposal Implementation Monitoring Section PROJECT: Tropicana Gold Project, Shire of Menzies, Shire of Laverton and the City of Kalgoorlie-Boulder

Audit Code	Subject	Action	How	Evidence	Satisfy	Advice	Phase	When	Status 2021
839:M10.1	Final Closure and Decommissioning Plan	At least five years prior to mine completion, the proponent shall prepare and submit a Final Closure and Decommissioning Plan to the requirements of the Chief Executive Officer of the Office of the Environmental Protection Authority, on advice of the Department of Mines and Petroleum	Preparation of a Final Closure and Decommissioning Plan in accordance with criteria.	Correspondence with OEPA approving the Plan	CEO	DMP	Overall	At least five years prior to mine completion	Not required at this stage
839:M10.2	Final Closure and Decommissioning Plan	The Final Closure and Decommissioning Plan shall be prepared consistent with: 1. ANZMEC/MCA 2000, <i>Strategic</i> <i>Framework for Mine Closure Planning</i> ; and 2. Department of Industry Tourism and Resources 2006 <i>Mine Closure and</i> <i>Completion</i> (Leading Practice Sustainable Development Program for the Mining Industry), Commonwealth Government, Canberra;	Preparation of a Final Closure and Decommissioning Plan in accordance with criteria.	Submit plan to CEO of OEPA and DMP Approval of Plan by OEPA.	CEO	DMP	Overall	At least five years prior to mine completion	Not required at this stage
839:M10.3	Final Closure and Decommissioning Plan	The Final Closure and Decommissioning Plan shall provide detailed technical information on the following: 1. final closure of all areas disturbed through implementation of the proposal so that they are safe, stable and non- polluting; 2. decommissioning of all plant and equipment; 3. disposal of waste materials; 4. final rehabilitation of waste dumps; tailings storage facilities and other areas (outside the mine pit(s)); 5. Management and monitoring following mine completion; and 6.inventory of all contaminated sites and proposed management.	Preparation of a Final Closure and Decommissioning Plan in accordance with criteria.	Submit plan to CEO of OEPA and DMP. Approval of the plan by OEPA.	CEO	DMP	Overall	At least five years prior to mine completion	Not required at this stage
839:M10.4	Final Closure and Decommissioning Plan	The proponent shall close, decommission and rehabilitate the proposal in accordance with the approved Final Closure and Decommissioning Plan	Implementation of the Final Closure and Decommissioning Plan Internal and external audits (as required) of the Final Closure and Decommissioning Plan	Closure, rehabilitation and Decommissioning activities detailed in the Project AER and summary included in Compliance Report	Minister for Environment		Overall	Ongoing	Not required at this stage

Comment

The TGM Mine Closure Plan was revised and updated in 2016/2017 in accordance with the 'Guidelines for Preparing Mines Closure Plans' (May 2015) and submitted to DMIRS in February 2017.

The TGM 2017 Mine Closure Plan was approved by DMIRS on 11 October 2018. The next update is due for submission to DMIRS in 2022.

The current Life of Mine (LOM) is 2029 and as such, TGM has more than five years to completion.

The TGM Mine Closure Plan was revised and updated in 2016/2017 in accordance with the 'Guidelines for Preparing Mines Closure Plans' (May 2015) and submitted to DMIRS in February 2017.

The TGM 2017 Mine Closure Plan was approved by DMIRS on 11 October 2018.

The current Life of Mine (LOM) is 2029 and as such, TGM has more than five years to completion.

The TGM Mine Closure Plan was revised and updated in 2016/2017 in accordance with the 'Guidelines for Preparing Mines Closure Plans' (May 2015) and submitted to DMIRS in February 2017.

The TGM 2017 Mine Closure Plan was approved by DMIRS on 11 October 2018.

The current Life of Mine (LOM) is 2029 and as such, TGM has more than five years to completion.

The current Life of Mine (LOM) is 2029 and as such, TGM has more than five years to completion.




GOVERNMENT OF WESTERN AUSTRALIA

ATTACHMENT 2: AUDIT TABLE

Proposal Implementation Monitoring Section PROJECT: Tropicana Gold Project, Shire of Menzies, Shire of Laverton and the City of Kalgoorlie-Boulder

Audit Code	Subject	Action	How	Evidence	Satisfy	Advice	Phase	When	Status 2021	
839:M10.5	Final Closure and Decommissioning Plan	The proponent shall make the Final Closure and Decommissioning Plan required by conditions 10-1 and 10-2 publicly available in a manner approved by the Chief Executive Officer of the Office of the Environmental Protection Authority	 In accordance with Proposal Implementation Monitoring Section – Fact Sheet 1 – Draft - Making Documents Publicly Available, unless otherwise instructed by the CEO; Adherence to a condition in a Statement requiring public availability of documents must occur within 14 days of submission of the documents to the CEO; and 14 days from the date of making documents publicly available, proponents shall provide evidence to the CEO to confirm that advertising or lodgement on website has been completed. 	Document available on website (and letter to CEO to confirm) Copy of Document to DEC Library and PIMB (OEPA)	CEO		Overall	Within 14 days of submission	Not required at this stage.	





Appendix B – Rehabilitation Summary



MEMORANDUM

Date: 15 November 2021

- To: TGM Environment Operations
- From: Matthew Stingemore

Subject: 2020 / 2021 Rehabilitation Summary: MS839 CAR

1 Rehabilitation Activities

A total of 110.19 ha of rehabilitation has been completed for TGM.

Table 1: Summary of rehabilitation completed for TGM

Disturbance Category	Rehabilitation (ha)
Access Roads / Tracks	1.55
Borrow Pit	82.15
Camp Site	14.08
Hardstand / Laydown	1.32
Other – Bore Infrastructure	1.35
Overhead Powerline	0.02
Turkeys Nest	9.72
TOTAL	110.19

1.1 Reporting Period

During the reporting period the following key rehabilitation activities were commenced and/or progressed at TGM:

- Commencement of primary rehabilitation earthworks on a section of the LWE Waste Landform.
- Completion of a growth medium characterisation project to review and optimise rehabilitation outcomes.
- Development of a conceptual TSF closure cover design.
- Review and update of the closure costs associated with the decommissioning and demolition of fixed plant infrastructure at TGM.

1.2 Previous Rehabilitation

During 2012-2013, borrow pits, turkeys nests and related infrastructure along the Pinjin Access Road corridor which were not required for future road maintenance activities were rehabilitated. Rehabilitation along the Access Road constitutes the majority of progressive rehabilitation completed for TGM to date.

Following completion of production bore development in the Process Water Supply Borefield (PWSB), areas not required for operational activities have been progressively rehabilitated. Areas rehabilitated include Turkeys Nests, Hardstand / Laydown and Bore Infrastructure.

THIS DOCUMENT IS UNCONTROLLED IN HARD COPY FORMAT								
Document Name TGM Rehabilitation Summary 1 of 3								
Author	Matt Stingemore	Last Approved By	Rosemarie Lane					
Issue Date 17/12/2021 Next Review Date 15/12/2022								



2 Waste Landform Rehabilitation

During the reporting period, primary rehabilitation earthworks were completed on a section of the LWE waste landform. Primary earthworks were undertaken over an approximately 15 ha area to construct waste landform batter slopes at 15° as per the TGM waste landform rehabilitation design.

The application of growth medium, contour ripping and seeding of the waste landform will be undertaken in the 2021/2022 reporting period.



Figure 1: Waste landform batter slope progressive rehabilitation.

3 Growth Medium Characterisation

During the reporting period a growth medium characterisation project was completed to provide an update on physical and chemical characteristics of growth medium and mine waste at TGM. The key purpose of this project was to identify opportunities for improvements to existing rehabilitation and closure designs or potential constraints to rehabilitation success.

A total of 120 samples of growth medium and mine waste were collected and sent for offsite laboratory analysis. The results of the sample analysis highlight that there is a substantial variation in the physical and chemical characteristics of the stockpile growth medium resources, both within and between stockpiles. A key finding from this investigation was the lower hydraulic conductivity values than those previously recorded. The heterogeneity of the particle size distribution and resulting range in hydraulic conductivity indicates that there is likely to be substantially more runoff and erosion from these materials than previously indicated from modelling data. It is also apparent that the water storage capacity of the growth medium materials, whist variable, is also likely to be considerably higher than previously measured / modelled.

THIS DOCUMENT IS UNCONTROLLED IN HARD COPY FORMAT								
Document NameTGM Rehabilitation Summary2 of 3								
Author	Matt Stingemore	Last Approved By	Rosemarie Lane					
Issue Date 17/12/2021 Next Review Date 15/12/2022								



Based on the physical and chemical characteristics of growth medium, the following alterations to the surface rehabilitation design for the waste landforms are proposed:

- Reduce the thickness of growth medium on the waste landform batters to approximately 0.5m.
- Rock armour (caprock or fresh NAF waste rock) be incorporated into the growth medium on all waste landform batters as surface armour.
- Deep contour ripping be applied to the WRL batters to incorporate competent rock into the surface GM material, improve surface drainage control and erosion stability.

An update on the outcomes from this project will be included in the 2022 TGM Mine Closure Plan.



Figure 2: Growth medium sample locations.

4 TSF Conceptual Cover Design

During the reporting period, a study was undertaken to identify the conceptual design for the TSF closure cover. The investigation included a review of recent growth medium, tailings and TSF design information, a review of TSF closure cover designs in Western Australia, an update to the TSF cover risk assessment and cover water balance modelling. A multi-criteria analysis (MCA) of TSF cover options was also conducted to select the preferred cover option.

Updated TSF cover water balance modelling has indicated that a capillary break / restriction of some kind is likely to be required to constrain excessive capillary rise of salts which may impact revegetation outcomes.

The outcome of this study identified the preferred TSF closure cover design to be:

• Optimised growth medium (0.5 m), with run-of-mine waste rock capillary restriction (0.5 m)'.

The following opportunities to refine the preferred TSF cover design concept were identified from the risk assessment and MCA:

- Define target vegetation species for rehabilitation of the TSF cover.
- Confirm the optimal depth of growth medium and capillary restriction layers to support sustained growth of the target vegetation via field-based trials.

5 Mine Closure Plan

The 2017 TGM Mine Closure Plan (MCP) was approved by DMIRS in October 2018 (REG ID 64407).

An updated MCP is required to be submitted to DMIRS in 2022.

	THIS DOCUMENT IS UNCONTROLLED IN HARD COPY FORMAT							
Document Name TGM Rehabilitation Summary 3 of 3								
Author	Matt Stingemore	Last Approved By	Rosemarie Lane					
Issue Date	Issue Date 17/12/2021 Next Review Date 15/12/2022							



Appendix C – Groundwater Monitoring Summary

Tropicana Gold Mine



MEMORANDUM

Date: 4 December 2021

- To: TGM Environment Team
- From: Leonie Pradella

Subject: 2020 / 2021 Groundwater Monitoring Results: MS839 CAR

1 Background: Tropicana Gold Mine Groundwater Trigger Values

1.1 Applicability of ANZECC and ARMCANZ Guidelines

Ministerial Statement 839 (MS839) Condition 8-1 requires that:

"The proponent shall ensure that run-off and/or seepage from the tailings storage facility and waste material landforms does not impact the quality of surface water or groundwater within or adjacent to the proposal area to exceed the trigger values for a slightly to moderately disturbed ecosystem provided for in Table 3.4.2 of Chapter 3 of the Australian and New Zealand Environment and Conservation Council and Agriculture and Resource Management Council of Australia and New Zealand 2000, *Australian Water Quality Guidelines for Fresh and Marine Waters* and its updates, taking into consideration natural background water quality".

As described in previous CAR reporting periods; in 2014 an internal review/audit by AGAA of the *Australian and New Zealand Environment Guidelines for Fresh and Marine Water Quality* (the Guidelines), specifically Tables 3.4.1 and Table 3.4.2, against results obtained from the Tropicana Gold Mine (TGM) environmental groundwater monitoring bores was undertaken. The review included the compilation of baseline monitoring data collected since the ENV series bores (ENVMB001 to ENVMB008) were installed (October 2013 – November 2014).

A review of the baseline data against the Guidelines trigger values for a slightly to moderately disturbed ecosystem (95% protection level) found that the Tropicana groundwater environment naturally exceeds a number of the Guidelines' trigger values and/or the Guidelines trigger values are too low to be detected by the NATA accredited laboratory engaged by TGM for water analysis. For example, Aluminium has been consistently recorded across the environmental monitoring bores by the laboratory as <0.1 milligrams per litre (mg/L), while the guideline value is 0.055 mg/L. Furthermore, the Guidelines were developed specifically for fresh and marine waters. The groundwater surrounding the TGM does not align with either fresh or marine waters, with Tropicana water quality ranging from saline to hypersaline (TDS ranging from 5,000 mg/L to 54,000 mg/L).

1.2 Adoption of Site-Specific Trigger Values

The intent of the Guidelines is to specify biological, water and sediment quality guidelines for protecting a range of aquatic ecosystems from fresh water to marine. The Guidelines state that they are not sufficient in themselves to protect ecosystem integrity; and that they must be used in the context of the local environmental condition and other important environmental factors. The guidelines should be applied to maintain ecosystems and protect from degradation.

In accordance with the Guidelines, site-specific baselines values have been established for TGM based on ground water monitoring undertaken between October 2013 to November 2014, and site-specific triggers have been developed to enable water quality changes to be identified. Triggers have been



developed for each parameter to allow a 10% variation in baseline ground water quality monitoring, as per the TGM Environmental Monitoring Strategy and the Guidelines. Therefore, although the triggers presented in the Guidelines are not considered relevant for TGM, the intent of the Guidelines has been adopted and implemented on site. The adopted triggers are consistent with MS839 Condition 8-1 as they "take into consideration natural background water quality".

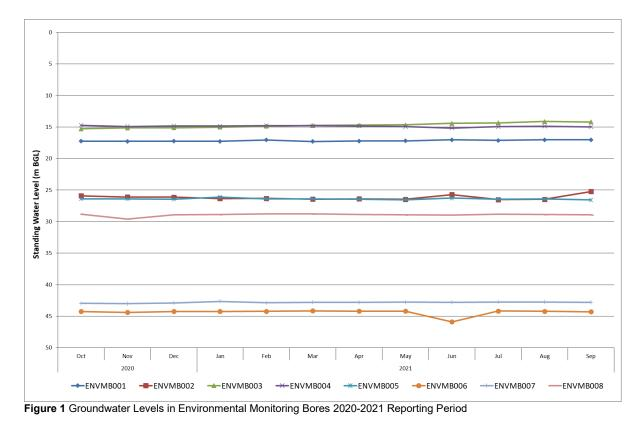
2 2020-2021 Groundwater Monitoring Results

During the reporting period (24 September 2020 – 23 September 2021) eight environmental monitoring bores (ENVMB001 to ENVMB008) water levels were measured on a monthly basis; with water quality samples collected quarterly. Groundwater monitoring of the ENV series monitoring bores has been undertaken since prior to TSF construction and used to establish baseline groundwater conditions with subsequent annual reporting to DWER under MS839. Locations of the ENV series bores is shown in Figure 5 (Attached).

2.1 Groundwater Levels

Monthly groundwater levels for each bore during the reporting period are presented in Figure 1.

- Monitoring bores ENVMB004-008 reported water level fluctuations of less than 0.5 m over the reporting period;
- ENVMB003 (west of the TSF) reported a 1.08 m rise in groundwater level; and
- ENVMB002 fluctuated over the reporting period, with an overall rise of 0.68 m in response to abstraction bore pumping.



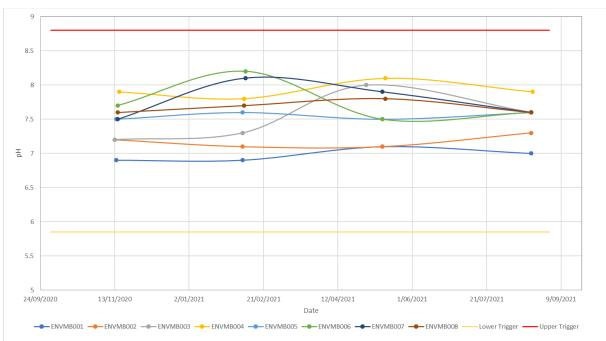


2.2 Groundwater Quality

Water quality indicators sampled on a monthly and quarterly basis are summarised below and are generally consistent with results reported in the previous CAR reporting period. Complete monitoring results are attached as Table 1.

2.2.1 pH

Laboratory pH results are presented in Figure 2 below.



• pH in all bores was within trigger level thresholds during the reporting period.

Figure 2 Laboratory pH in Environmental Monitoring Bores 2020-2021 Reporting Period

2.2.2 Total Dissolved Solids

Concentrations of total dissolved solids (TDS) were consistent with previous reporting periods, as summarised in Figure 3.

- ENVMB004 was reported at, or slightly below, the lower trigger value and is in the brackish range. This represents the lower limit of salinity within the operational area, in the up-hydraulic gradient portion of the paleochannel system flowing broadly northward to the salt lake system north of the process water supply borefield;
- TDS in ENVMB001 remained hypersaline, and above the upper trigger value, as in previous periods, with a slight upward trend; and
- ENVMB002-003 and 005-008 were all within trigger value thresholds, ranging from saline to hypersaline and were consistent with previous years.

Tropicana Gold Mine



Groundwater Monitoring Results

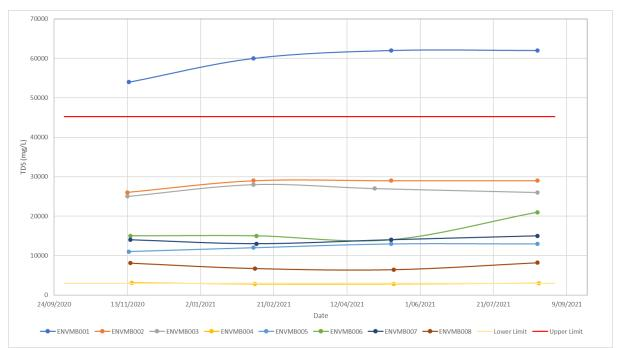


Figure 3 Total Dissolved Solids in Environmental Monitoring Bores 2020-2021 Reporting Period

2.2.3 Weak Acid Dissociable Cyanide

Weak acid dissociable (WAD) cyanide results are presented below (Figure 4).

- WAD cyanide was not reported above the laboratory limit of reporting (LOR) in bores ENVMB003-005 and ENVMB007-008;
- WAD CN was reported at concentrations between LOR and 0.022 mg/L at ENVMB001 during the reporting period, which is a comparable frequency to 2020 results. This monitoring bore is directly down-hydraulic gradient from the TSF and within the cone of depression of abstraction bores in this area;
- WAD CN was reported at concentrations between LOR and 0.018 mg/L at ENVMB006 during the reporting period however this remains consistent with previously reported values for this bore.



Groundwater Monitoring Results

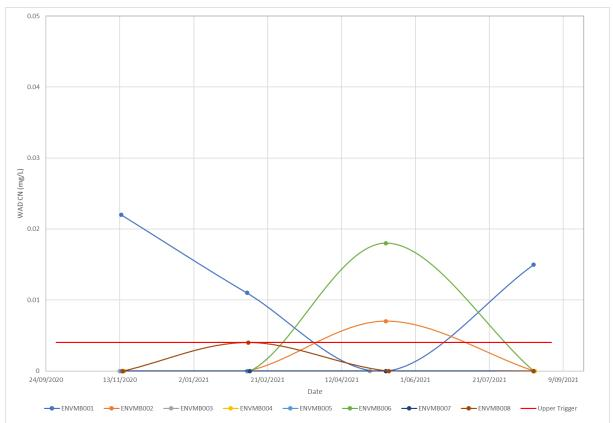


Figure 4 WAD Cyanide in Environmental Monitoring Bores 2020-2021 Reporting Period

2.2.4 Major Cations and Anions

Quarterly monitoring results for major ionic species are presented in Table 2 (attached).

- Calcium, magnesium, potassium, sodium and chloride were generally reported above the upper trigger value at ENVMB001. This is reflected in the higher TDS values reported in this bore in Section 2.2.2;
- Magnesium, potassium, sodium, chloride and sulphate were generally depleted, and reported below the lower trigger value at ENVMB004, also in agreement with the TDS values reported above.

2.2.5 Heavy Metals

Quarterly monitoring results for heavy metals are presented in Table 1 (attached).

- Cobalt was reported above the upper trigger limit at ENVMB001, ENVMB002, ENVMB003 and ENVMB005 in most monitoring events;
- Nickel was reported above the upper trigger limit at most monitoring locations except for ENVMB004 and ENVMB008;
- ENVMB004 and ENVMB008 were depleted in boron, at concentrations below the lower trigger value in all monitoring events.

3 Discussion and Conclusions

The operation of the TSF has been observed to have had a localised impact to groundwater quality during the reporting period, in particularly at ENVMB001. Localised changes in groundwater quality are not considered to have had any detrimental impact to environmental values. The existing groundwater environment is typically saline to hypersaline and has no known beneficial users.



Monitoring of vegetation condition in proximity to operational areas has not identified any impacts to vegetation health associated with changes in groundwater quality.

To mitigate potential impacts to environmental values, AGAA implemented a Seepage Mitigation Project in 2016 – refer to Section 4.2 of the CAR for additional information. AGAA will continue to monitor groundwater across the TGM and will implement additional mitigation actions as and when required to minimise the environmental impacts of the operation.



Groundwater Monitoring Results



Figure 5 ENVMB001-008 Locations



Groundwater Monitoring Results

Table 1 Groundwater Characteristics

10% Variance from	Lower Trigger Value	5.85	5040	2943	-
Baseline	Upper Trigger Value	8.8	54670	45210	0.004
Data Point	Date	pH (pH units)	EC (μS/cm)	TDS (mg/L)	WAD CN (mg/L)
ENVMB001	14/11/2020	6.9	73000	54000	0.022
ENVMB001	7/02/2021	6.9	79000	60000	0.011
ENVMB001	12/05/2021	7.1	76000	62000	<0.004
ENVMB001	20/08/2021	7	81000	62000	0.015
ENVMB002	13/11/2020	7.2	38000	26000	<0.004
ENVMB002	7/02/2021	7.1	39000	29000	<0.004
ENVMB002	12/05/2021	7.1	40000	29000	0.007
ENVMB002	20/08/2021	7.3	39000	29000	<0.004
ENVMB003	13/11/2020	7.2	37000	25000	<0.004
ENVMB003	7/02/2021	7.3	37000	28000	<0.004
ENVMB003	1/05/2021	8	37000	27000	<0.004
ENVMB003	20/08/2021	7.6	37000	26000	<0.004
ENVMB004	16/11/2020	7.9	4200	3100	<0.004
ENVMB004	8/02/2021	7.8	4400	2800	<0.004
ENVMB004	14/05/2021	8.1	4500	2800	<0.004
ENVMB004	21/08/2021	7.9	4900	3000	<0.004
ENVMB005	14/11/2020	7.5	18000	11000	<0.004
ENVMB005	7/02/2021	7.6	19000	12000	<0.004
ENVMB005	12/05/2021	7.5	21000	13000	<0.004
ENVMB005	20/08/2021	7.6	21000	13000	<0.004
ENVMB006	15/11/2020	7.7	21000	15000	<0.004
ENVMB006	9/02/2021	8.2	21000	15000	<0.004
ENVMB006	12/05/2021	7.5	21000	14000	0.018
ENVMB006	20/08/2021	7.6	30000	21000	<0.004
ENVMB007	15/11/2020	7.5	22000	14000	<0.004
ENVMB007	9/02/2021	8.1	21000	13000	<0.004
ENVMB007	12/05/2021	7.9	22000	14000	<0.004
ENVMB007	20/08/2021	7.6	21000	15000	<0.004
ENVMB008	15/11/2020	7.6	13000	8100	<0.004
ENVMB008	8/02/2021	7.7	10000	6700	0.004
ENVMB008	14/05/2021	7.8	12000	6400	<0.004
ENVMB008	20/08/2021	7.6	13000	8200	<0.004

Legend: Upper trigger value exceeded Lower trigger value exceeded µS/cm = microsiemens per centimetre . mg/L = milligrams per litre



Groundwater Monitoring Results

Table 2 Groundwater Water Quality Analytical Results

10% Variance from	Lower Trigger Value	56.7	117	51.3	494.1	2250		<10	108	135						3.51
Baseline	Upper Trigger Value	704	2090	924	10670	18700		176	5070	682	<5		0.55			12.1
Data Point	Date	Calcium - Dissolved (mg/L)	Magnesium - Dissolved (mg/L)	Potassium - Dissolved (mg/L)	Sodium - Dissolved (mg/L)	Chloride (Cl-) in water (mg/L)	Fluoride by ISE (mg/L)	Nitrate as NO3 (mg/L)	Sulphate (SO4) in water (mg/L)	Bicarbonate Alkalinity as CaCO3 (mg/L)	Hydroxide Alkalinity as CaCO3 (mg/L)	Antimony (Sb) - Dissolved (mg/L)	Arsenic (As) - Dissolved (mg/L)	Barium (Ba) - Dissolved (mg/L)	Beryllium (Be) - Dissolved (mg/L)	Boron (B) - Dissolved (mg/L)
ENVMB001	14/11/2020	1700	2700	1000	12000	32000	<2	74	3400	190	<5	<0.02	<0.02	0.056	<0.02	8.7
ENVMB001	7/02/2021	1700	2700	970	13000	30000	<2	63	2900	190	<5	<0.02	<0.02	0.053	<0.02	9.6
ENVMB001	12/05/2021	1900	2800	1100	15000	34000	<2	59	3300	160	<5	<0.02	<0.02	0.062	<0.02	9.6
ENVMB001	20/08/2021	1900	2500	2100	13000	33000	1.2	59	3300	180	<5	<0.02	<0.02	0.055	<0.02	8.4
ENVMB002	13/11/2020	450	1400	470	6300	14000	<1	100	3200	190	<5	<0.01	<0.01	0.024	<0.01	7.5
ENVMB002	7/02/2021	460	1400	470	6400	13000	<1	140	2900	180	<5	<0.01	<0.01	0.023	<0.01	8.6
ENVMB002	12/05/2021	520	1500	470	7300	14000	<1	100	3400	200	<5	<0.01	<0.01	0.024	<0.01	8.6
ENVMB002	20/08/2021	470	1300	470	6500	14000	0.7	120	3400	180	<5	<0.01	<0.01	0.025	<0.01	7.8
ENVMB003	13/11/2020	350	1200	470	6500	13000	1.2	78	3500	210	<5	<0.01	<0.01	0.054	<0.01	8.5
ENVMB003	7/02/2021	340	1200	440	6400	13000	1.2	78	3100	210	<5	<0.01	<0.01	0.05	<0.01	9.6
ENVMB003	1/05/2021	350	1200	470	6900	12000	1.2	89	3600	190	<5	<0.01	<0.01	0.051	<0.01	9.3
ENVMB003	20/08/2021	350	1200	480	6600	13000	1.2	100	3500	200	<5	<0.01	<0.01	0.048	<0.01	9
ENVMB004	16/11/2020	210	110	45	360	1300	0.4	81	67	110	<5	<0.001	<0.001	0.22	<0.001	0.78
ENVMB004	8/02/2021	210	120	49	370	1300	0.5	83	80	120	<5	<0.001	<0.001	0.23	<0.001	0.99
ENVMB004	14/05/2021	230	130	48	380	1300	0.4	79	80	110	<5	<0.001	<0.001	0.26	<0.001	1
ENVMB004	21/08/2021	260	140	56	440	1500	0.3	82	140	120	<5	<0.001	<0.001	0.2	<0.001	1
ENVMB005	14/11/2020	100	290	210	3500	5000	0.8	140	1600	600	<5	<0.005	<0.005	0.04	<0.005	7.1
ENVMB005	7/02/2021	110	320	200	3400	4900	0.8	150	1300	600	<5	<0.005	<0.005	0.033	<0.005	7
ENVMB005	12/05/2021	150	410	230	3800	6400	<1	150	1800	560	<5	<0.005	<0.005	0.037	<0.005	7.2
ENVMB005	20/08/2021	1100	1500	680	9400	6100	0.8	140	1800	570	<5	<0.01	<0.01	0.046	<0.01	7.8
ENVMB006	15/11/2020	380	770	160	3200	6900	<0.5	13	2200	440	<5	<0.005	<0.005	0.03	<0.005	4.6
ENVMB006	9/02/2021	400	780	160	3100	6400	<1	13	1800	<5	<5	<0.005	<0.005	0.042	<0.005	4.7
ENVMB006	12/05/2021	400	770	170	3300	6600	<1	21	2200	420	<5	<0.005	<0.005	0.027	<0.005	5.3
ENVMB006	20/08/2021	470	1100	340	5100	10000	0.6	58	2800	320	<5	<0.005	<0.005	0.022	<0.005	6.4
ENVMB007	15/11/2020	430	670	170	3400	6400	<0.5	2.3	2000	430	<5	<0.005	<0.005	0.056	<0.005	5.4
ENVMB007	9/02/2021	380	670	150	3100	6200	<1	2.5	1800	410	<5	<0.005	<0.005	0.051	<0.005	4.9
ENVMB007	12/05/2021	450	730	160	3400	6700	<1	1.3	2200	440	<5	<0.005	<0.005	0.054	<0.005	5.2
ENVMB007	20/08/2021	450	710	150	3300	6700	<0.5	0.9	2200	420	<5	<0.005	<0.005	0.052	<0.005	4.7
ENVMB008	15/11/2020	390	470	86	1700	3900	<0.3	43	1300	210	<5	<0.002	<0.002	0.051	<0.002	2.6
ENVMB008	8/02/2021	310	340	62	1200	2700	<0.5	53	960	190	<5	<0.005	<0.005	0.1	<0.005	2
ENVMB008	14/05/2021	330	410	69	1500	3300	<0.5	47	1200	190	<5	<0.002	<0.002	0.069	<0.002	2.3
ENVMB008	20/08/2021	370	460	88	1700	3600	<0.5	47	1200	200	<5	<0.002	<0.002	0.062	<0.002	2.5

Legend:

Upper trigger value exceeded Lower trigger value exceeded mg/L = milligrams per litre

[Lower Trigger												
10% Variance from Baseline	Value												
Dasenne	Upper Trigger Value	0.0055			0.0132	0.11	1.98	0.33	4.07		0.022		0.154
Data Point	Date	Cadmium (Cd) - Dissolved (mg/L)	Chromium. Cr3+ (mg/L)	Chromium. Cr6+ (mg/L)	Cobalt (Co) - Dissolved (mg/L)	Copper (Cu) - Dissolved (mg/L)	Iron (Fe) - Dissolved (mg/L)	Lead (Pb) - Dissolved (mg/L)	Manganese (Mn) - Dissolved (mg/L)	Mercury (Hg) - Dissolved (mg/L)	Nickel (Ni) - Dissolved (mg/L)	Selenium (Se) - Dissolved (mg/L)	Zinc (Zn) - Dissolved (mg/L)
ENVMB001	14/11/2020	<0.002	<0.05	0.004	1.2	<0.02	<0.1	<0.02	0.14	0.0012	0.034	<0.02	<0.1
ENVMB001	7/02/2021	<0.002	<0.05	0.004	1.1	<0.02	0.12	<0.02	0.22	0.00082	0.022	<0.02	0.12
ENVMB001	12/05/2021	<0.002	<0.05	0.003	1.1	<0.02	<0.1	<0.02	0.38	0.00054	0.021	<0.02	0.14
ENVMB001	20/08/2021	<0.002	<0.05	0.002	1.1	0.024	0.14	<0.02	0.84	0.00033	0.025	<0.02	0.13
ENVMB002	13/11/2020	<0.001	<0.05	0.008	0.21	0.013	<0.05	<0.01	0.16	0.0018	0.026	0.011	0.13
ENVMB002	7/02/2021	<0.001	<0.05	0.01	0.28	0.016	<0.05	<0.01	0.14	0.0016	0.026	0.02	0.13
ENVMB002	12/05/2021	<0.001	<0.05	0.008	0.25	0.016	<0.05	<0.01	0.19	0.0012	0.028	0.02	0.16
ENVMB002	20/08/2021	<0.001	<0.05	0.007	0.27	0.018	0.057	<0.01	0.18	0.0013	0.03	0.021	0.13
ENVMB003	13/11/2020	0.0015	<0.05	0.009	0.036	0.022	<0.05	<0.01	0.037	< 0.00005	0.032	0.02	0.12
ENVMB003	7/02/2021	0.0012	<0.05	0.01	0.036	0.014	<0.05	<0.01	0.031	<0.00005	0.046	0.031	0.13
ENVMB003	1/05/2021	0.0016	<0.05	0.01	0.05	<0.01	<0.05	<0.01	0.052	<0.00005	0.069	0.015	0.071
ENVMB003	20/08/2021	0.0013	<0.05	0.009	0.061	0.017	<0.05	<0.01	0.042	<0.00005	0.059	0.041	0.12
ENVMB004	16/11/2020	<0.0001	<0.05	<0.001	<0.001	<0.001	<0.005	<0.001	<0.001	<0.00005	0.001	<0.001	0.009
ENVMB004	8/02/2021	<0.0001	<0.05	<0.001	<0.001	0.002	0.013	<0.001	0.002	<0.00005	0.003	<0.001	0.024
ENVMB004	14/05/2021	< 0.0001	<0.05	<0.001	<0.001	0.001	<0.005	<0.001	<0.001	<0.00005	0.004	<0.001	< 0.005
ENVMB004	21/08/2021	< 0.0001	<0.05	<0.001	<0.001	0.003	<0.005	<0.001	<0.001	<0.00005	0.004	<0.001	0.018
ENVMB005	14/11/2020	< 0.0005	<0.05	0.007	<0.005	0.007	<0.025	< 0.005	0.007	< 0.00005	0.01	0.008	0.049
ENVMB005	7/02/2021	<0.0005	<0.05	<0.001	0.007	0.007	<0.025	< 0.005	0.025	<0.00005	0.009	0.007	0.07
ENVMB005	12/05/2021	< 0.0005	<0.05	0.003	0.027	0.01	<0.025	< 0.005	0.044	<0.00005	0.026	0.012	0.091
ENVMB005	20/08/2021	< 0.001	<0.05	0.003	0.65	0.016	0.069	<0.01	0.49	0.00024	0.024	<0.01	0.1
ENVMB006	15/11/2020	< 0.0005	<0.05	0.004	<0.005	0.01	<0.025	< 0.005	0.007	< 0.00005	0.043	0.007	0.086
ENVMB006	9/02/2021	< 0.0005	<0.05	0.006	< 0.005	0.009	<0.025	< 0.005	0.007	<0.00005	0.009	0.01	0.072
ENVMB006	12/05/2021	< 0.0005	<0.05	0.004	<0.005	0.017	<0.025	< 0.005	0.005	<0.00005	0.033	0.008	0.16
ENVMB006	20/08/2021	<0.0005	<0.05	0.006	0.13	0.017	0.062	< 0.005	0.1	0.00059	0.044	0.007	0.14
ENVMB007	15/11/2020	<0.0005	<0.05	<0.001	<0.005	0.006	<0.025	<0.005	0.23	<0.00005	0.024	0.006	0.058
ENVMB007	9/02/2021	<0.0005	<0.05	<0.001	<0.005	< 0.005	<0.025	< 0.005	0.16	<0.00005	0.019	<0.005	<0.025
ENVMB007	12/05/2021	<0.0005	<0.05	0.002	<0.005	0.011	<0.025	<0.005	0.69	<0.00005	0.029	<0.005	0.066
ENVMB007	20/08/2021	<0.0005	<0.05	<0.001	<0.005	0.017	0.038	<0.005	0.41	<0.00005	0.034	<0.005	0.088
ENVMB008	15/11/2020	<0.0002	<0.05	0.002	<0.002	0.007	<0.01	<0.002	<0.002	<0.00005	0.003	0.011	0.038
ENVMB008	8/02/2021	<0.0005	<0.05	0.003	<0.005	<0.005	<0.025	<0.005	<0.005	<0.00005	<0.005	0.011	0.045
ENVMB008	14/05/2021	<0.0002	<0.05	0.005	<0.002	0.004	<0.01	<0.002	0.006	<0.00005	0.008	0.013	0.037
ENVMB008	20/08/2021	<0.0002	<0.05	0.004	<0.002	0.007	<0.01	<0.002	0.038	< 0.00005	0.015	0.017	0.046

Legend:

Upper trigger value exceeded Lower trigger value exceeded mg/L = milligrams per litre



Appendix D – Stormwater Monitoring Summary

Tropicana Gold Mine



Stormwater Monitoring Results

MEMORANDUM

Date:	4 December 2021
То:	TGM Environment Team
From:	Leonie Pradella
Subject:	2020 / 2021 Stormwater Monitoring Results: MS839 CAR

Stormwater (previously referred to as Surface Water) quality monitoring is undertaken in accordance with the Tropicana Gold Mine Environmental Monitoring Strategy, with samples collected following significant rainfall events of over 20 millimetres (mm) in 24 hours, or when stormwater is observed in collection locations.

Stormwater monitoring locations have been established in and around the TGM operational area. As the natural topography immediately surrounding TGM does not contain any surface water features, monitoring of run-off from stormwater events is restricted to potential water collection areas within the mine disturbance footprint.

Event sampling was undertaken on two occasions during the reporting period following a significant rainfall event:

- 11 December 2020 (20.2 mm)
- 2-3 March 2021 (21.0 mm)

The following locations were sampled (Figure 1) during the two events only if they contained water.

Monitoring Point	Description
TGMSW01	Diversion Drain - Northern side of TSF
TGMSW02	Diversion Drain - Western side of TSF
TGMSW03	Diversion Drain - Southern side of TSF
TGMSW04	Diversion Drain - Western side of Geology Laydown
TGMSW05	Diversion Drain - Village Access Road
TGMSW06	Diversion Drain - Fine Ore Stockpile
TGMSW07	Diversion Drain - Fine Ore Stockpile
TGMSW08	Diversion Drain - Eastern side of Twin Turkey Nest
TGMSW09	Low Point within Active Mining Area
TGMSW10	Low Point within Active Mining Area



Stormwater Monitoring Results




Figure 1 Stormwater Sampling Locations



1 2020 / 2021 Stormwater Monitoring Results

Results obtained from Stormwater sampling conducted during the reporting period are discussed briefly below and provided in Table 1 attached.

1.1 Physical Parameters

- pH was neutral at all locations sampled in both monitoring events except for TGMSW02 which recorded a pH of 4.8 during the first event in December 2020;
- Total Dissolved Solids were in the fresh to saline range. This is to be expected as hypersaline water is used in dust suppression in cleared areas, therefore salts would be mobilised during rain events;
- Total Suspended Solids was generally low, with only TGMSW05 reporting a higher result during the first event in December. This area would receive runoff from the fine ore stockpile so would have more surface dust available to be mobilised.

1.2 Hydrocarbons and BTEX Compounds

- Total Recoverable Hydrocarbons (TRH) C6 C36 mg/L recorded across the sampling locations ranged between below the detection limit of 0.05 mg/L to 2.7 mg/L:
 - TGMSW02 recorded 2.7 mg/L during the first rainfall event, however the second event was below detection limits;
 - TGMSW03 recorded a reading of 0.9 mg/L during the first rainfall event however was below detection limits for the second event.



Stormwater Monitoring Results

 Table 1 Stormwater Laboratory Results

			F	Physical Pa	arameter	S	Major Anions and Cations									
Rain Event	Sample Point	Date	pH (pH units)	Electrical Conductivity (EC) (µS/cm)	Total Dissolved Solids (TDS) (mg/L)	Total Suspended Solids (TSS) (mg/L)	Carbonate Alkalinity as CO3 (mg/L)		Hardness as CaCO3 - Total (mg/L)		Sulphate (SO4) in water (mg/L)	Nitrate as NO3 (mg/L)	Calcium (Ca) - Total (mg/L)	Magnesium (Mg) - Total (mg/L)		Sodium (Na) - Total (mg/L)
	TGMSW01	11/12/2020	7.7	66	330	130	<1	40	22	3	3	0.2	4.8	2.5	3	11
	TGMSW02	11/12/2020	4.8	57000	43000	580	<1	<5	7600	27000	6000	55	320	1700	770	12000
20.2 mm	TGMSW03	11/12/2020	7.3	30000	20000	120	<1	30	4300	13000	2000	29	900	490	170	5400
20.2 11111	TGMSW04	11/12/2020	7.5	28000	18000	200	<1	34	3900	11000	1500	35	710	530	140	4800
	TGMSW05	11/12/2020	7.7	44000	29000	68000	<1	32	9100	20000	2700	65	1400	1400	380	8500
	TGMSW06	11/12/2020	7.9	230	190	790	<1	48	73	31	9	0.5	13	10	8.2	15
	TGMSW01	2/03/2021	7.4	5100	2900	210	<1	37	710	1600	430	8.1	110	100	43	770
	TGMSW02	2/03/2021	7.4	7900	4600	25	<1	24	1000	2600	610	9.2	230	110	47	1200
	TGMSW03	2/03/2021	7.2	11000	6500	23	<1	26	1400	3900	760	12	320	150	61	1700
21.0 mm	TGMSW04	2/03/2021	7.4	5500	3100	19	<1	20	830	1700	410	7.5	190	87	30	740
	TGMSW05	3/03/2021	7.3	6400	3700	12	<1	28	900	2000	440	9.4	210	94	36	880
	TGMSW07	3/03/2021	7.5	1300	740	43	<1	31	160	390	91	4.8	48	10	11	170
	TGMSW09	3/03/2021	7.5	2000	1100	19	<1	31	300	450	230	2.7	86	22	13	240

						Cyanides									
Rain Event	Sample Point	Date	Aluminium (Al) - Total (mg/L)	Arsenic (As) - Total (mg/L)	Cadmium (Cd) - Total (mg/L)	Chromium (Cr) - Total (mg/L)	Copper (Cu) - Total (mg/L)	Iron (Fe) - Total (mg/L)	Lead (Pb) - Total (mg/L)	Manganese (Mn) - Total (mg/L)	Mercury (Hg) - Total (mg/L)			- Cyanide (CN) Total (mg/L)	
	TGMSW01	11/12/2020	11	0.002	<0.0001	0.03	0.012	13	0.013	0.11	<0.00005	0.012	<0.004	< 0.004	< 0.004
	TGMSW02	11/12/2020	51	<0.02	<0.002	0.032	<0.02	8.9	<0.02	0.63	0.00014	0.031	< 0.004	0.006	< 0.004
20.2 mm	TGMSW03	11/12/2020	3.1	<0.01	0.0016	0.018	<0.01	6.6	< 0.01	0.29	0.00008	<0.01	0.01	0.021	0.011
20.2 11111	TGMSW04	11/12/2020	6.5	<0.01	<0.001	0.034	< 0.01	15	< 0.01	0.34	<0.00005	<0.01	< 0.004	0.008	< 0.004
	TGMSW05	11/12/2020	1200	0.17	0.0054	7.8	1.6	4000	1.5	17	0.00058	1.7	< 0.004	0.013	< 0.004
	TGMSW06	11/12/2020	19	0.007	0.0002	0.054	0.043	20	0.061	0.38	<0.00005	0.037	0.008	0.011	0.009
	TGMSW01	2/03/2021	4	0.001	<0.0001	0.015	0.007	6.1	0.006	0.25	<0.00005	0.007	< 0.004	< 0.004	< 0.004
	TGMSW02	2/03/2021	1.3	< 0.001	0.0002	0.003	0.002	0.9	< 0.001	0.057	<0.00005	0.002	< 0.004	< 0.004	< 0.004
	TGMSW03	2/03/2021	1.1	0.001	0.0007	0.003	0.003	0.87	0.002	0.11	<0.00005	0.005	< 0.004	< 0.004	< 0.004
21.0 mm	TGMSW04	2/03/2021	1.6	< 0.001	< 0.0001	0.003	0.002	1.1	0.001	0.049	< 0.00005	0.028	< 0.004	< 0.004	< 0.004
	TGMSW05	3/03/2021	0.76	< 0.001	<0.0001	0.002	0.003	0.48	< 0.001	0.062	<0.00005	0.005	< 0.004	< 0.004	< 0.004
	TGMSW07	3/03/2021	1.4	< 0.001	<0.0001	0.004	0.006	2.2	0.005	0.054	< 0.00005	0.006	< 0.004	< 0.004	< 0.004
	TGMSW09	3/03/2021	1.8	< 0.001	<0.0001	0.003	0.002	1.2	0.002	0.028	< 0.00005	0.008	< 0.004	< 0.004	< 0.004

					BTEX			Total Recoverable Hydrocarbons									
Rain Event	Sample Point	Date	Benzene (mg/L)	Ethylbenzene (mg/L)	Toluene (mg/L)	m/p-xylene (mg/L)	o-xylene (mg/L)	TRH C6-C10 less BTEX (F1) (mg/L)	TRH >C16- C34 (F3) (mg/L)	TRH >C34- C40 (F4) (mg/L)	TRH C6-C9 (mg/L)	TRH C6-C10 (mg/L)	TRH C10-C14 (mg/L)	TRH C15-C28 (mg/L)	TRH C29-C36 (mg/L)	TRH C6-C36 Total (mg/L)	
	TGMSW01	11/12/2020	<0.0005	<0.0005	<0.0005	<0.001	<0.0005	<0.05	<0.5	<0.5	<0.04	<0.05	<0.05	<0.2	<0.2	<0.5	
	TGMSW02	11/12/2020	<0.0005	<0.0005	<0.0005	<0.001	<0.0005	<0.05	2.1	<0.5	<0.04	<0.05	0.32	2.1	0.2	2.7	
20.2 mm	TGMSW03	11/12/2020	<0.0005	<0.0005	<0.0005	<0.001	<0.0005	<0.05	0.8	<0.5	<0.04	<0.05	0.11	0.8	<0.2	0.9	
20.2 11111	TGMSW04	11/12/2020	<0.0005	<0.0005	<0.0005	<0.001	<0.0005	<0.05	<0.5	<0.5	<0.04	<0.05	<0.05	0.4	<0.2	<0.5	
	TGMSW05	11/12/2020	<0.0005	< 0.0005	<0.0005	<0.001	<0.0005	<0.05	<0.5	<0.5	<0.04	< 0.05	< 0.05	<0.2	<0.2	<0.5	
	TGMSW06	11/12/2020	<0.0005	<0.0005	<0.0005	<0.001	<0.0005	<0.05	<0.5	<0.5	<0.04	<0.05	<0.05	<0.2	<0.2	<0.5	
	TGMSW01	2/03/2021	<0.0005	<0.0005	<0.0005	<0.001	<0.0005	<0.05	<0.5	<0.5	<0.04	<0.05	<0.05	0.3	<0.2	<0.5	
	TGMSW02	2/03/2021	<0.0005	<0.0005	<0.0005	<0.001	<0.0005	<0.05	<0.5	<0.5	<0.04	<0.05	0.09	0.4	<0.2	<0.5	
	TGMSW03	2/03/2021	<0.0005	<0.0005	<0.0005	<0.001	<0.0005	<0.05	<0.5	<0.5	<0.04	<0.05	<0.05	0.4	<0.2	<0.5	
21.0 mm	TGMSW04	2/03/2021	<0.0005	<0.0005	<0.0005	<0.001	<0.0005	<0.05	<0.5	<0.5	<0.04	<0.05	<0.05	<0.2	<0.2	<0.5	
	TGMSW05	3/03/2021	<0.0005	<0.0005	<0.0005	<0.001	<0.0005	<0.05	<0.5	<0.5	< 0.04	< 0.05	< 0.05	<0.2	<0.2	<0.5	
	TGMSW07	3/03/2021	<0.0005	<0.0005	<0.0005	<0.001	<0.0005	<0.05	<0.5	<0.5	<0.04	<0.05	<0.05	<0.2	<0.2	<0.5	
	TGMSW09	3/03/2021	<0.0005	<0.0005	<0.0005	<0.001	<0.0005	<0.05	<0.5	<0.5	<0.04	<0.05	<0.05	<0.2	<0.2	<0.5	



Appendix E – Water Quality Monitoring Method Audit



Audited by:	Leonie Pradella	Date of Audit:	20/10/2021
Supervisor:	Jordan Baker		

	Maritanian Provention	Compliance	(place x in ap	oplicable box)	
1	Monitoring Preparation	Yes	No	N/A	Observations / Findings / Comments
1.1	Is there a record of the sampling site locations	х			Maps and shapefiles are available of the environmental monitoring bores and the Stormwater (previously referred to as Surface Water) collection points (sampling locations). A workspace has also been created in MapInfo which indicates where all monitoring locations are and can also be utilised in the field. All monitoring bores are labelled with their unique ID.
1.2	Sampling device is calibrated prior to each monitoring event	х			Monitoring equipment is calibrated on site each month prior to the groundwater monitoring occurring. The water quality meter is sent
1.3	Water quality parameter meter is calibrated prior to each monitoring event	х			for off-site calibration and servicing every six months. Calibration solution is checked monthly against expiry date and re- ordered if required. A monthly calendar reminder has been set for the Environmental Officers to conduct this check.
1.4	Field staff have had sufficient training and experience to undertake the sampling	х			A Verification of Competency (VOC) is conducted on all employees prior to being allowed to conduct field monitoring alone.
1.5	All equipment and field instruments are kept clean and in good working order	х			All equipment is stored within an air-conditioned sea container, in storage containers when not in use to avoid exposure to sunlight and dust. A monthly inspection on all equipment is conducted where probes checked and cleaned. All equipment is cleaned following all monitoring events.
1.6	Sampling protocols and procedures in place for field sampling, transport and storage	х			
1.7	Procedures provide detailed descriptions for collecting, labelling, transporting and storing samples and the necessary ancillary field data.	х			Detailed work instructions exist for the sampling, labelling, preservation, transport and storage of samples. Quality assurance and quality control procedures are built into the
1.8	Specific procedures and protocols have been developed and specify the sample collection device, type of storage container, preservation procedures, type and numbers of quality control samples to be taken.	Х			work instructions as well. Staff conducting monitoring are signed off as competent against all relevant work instructions prior to conducting the tasks unsupervised.



4	Monitoring Proposition	Compliance	(place x in ap	plicable box)	Observations / Findings / Comments		
	Monitoring Preparation	Yes	No	N/A	Observations / Findings / Comments		
1.9	Exact locations of sampling sites and any sub sites are recorded in the sampling protocol.	х			Sampling locations including maps, map info files and .gpx files of monitoring locations and the tracks to the monitoring locations.		
1.10	Procedures are in place for handling, tracking and correcting data.	х			There is a detailed work instruction in place to ensure that correct handling, tracking and storage of data. Staff are signed off as competent.		
		10	0	0	100 %		
		10	1	10			

2	Contamination Prevention	Compliance	(place x in ap	plicable box)	Observations / Eindings / Commants			
2		Yes	No	N/A	Observations / Findings / Comments			
2.1	Field measurements are made on separate sub- samples of water (not in the laboratory samples).	х			Field measurements are taken using separate sub-samples of water.			
2.2	Only sample containers supplied by the analytical laboratory are utilised.	х			All sample containers, including appropriate preservatives are supplied by SGS laboratory.			
2.3	The insides of containers do not come into contact with hands or objects	х			There is no direct contact with the insides of containers.			
2.4	Sample containers are kept in a clean environment away from dust and dirt.	х			Samples are stored in containers within a sea container. During sampling and sample dispatch, containers are stored within sealed eskies to prevent contamination.			
2.5	Sampling staff use plastic disposable gloves when handling sample containers at every stage during sampling.	х			Disposable nitrile gloves are currently utilised during sampling activities, with fresh gloves used for each sample location			
2.6	Sampling equipment including containers, water quality parameter probes, pumps and bailers are rinsed with deionised water in between samples to prevent cross contamination.	x			Equipment is decontaminated between each monitoring event using DI water and Decon90 solution (where appropriate). Where samples are collected using a low flow pump, sample water is run through the pump for a minimum of 15 – 20 minutes to ensure the previous sample has been fully purged from the line. Where low flow sampling is not possible, a bailer is utilised and is decontaminated between each monitoring location.			
	·	6	0	0	100 %			
		6	I	6				



			Compliance		
3	Sample Collection	Yes	No	N/A	Observations / Findings / Comments
3.1	Samples are collected in the appropriate bottles for the analyte being tested.	Х			Bottles required for each sampling event are detailed within the field record sheet.
3.2	The depth below ground level at which the sample is taken is always recorded	х			A water level meter is utilised to record this information during each sampling event. Data is recorded on the field sheet.
3.3	Water levels are measured before prior to pumping	х			Water levels are always recorded prior to pumping.
3.4	Sampling device ensures representative sample of the aquifer is obtained (sample is derived from the aquifer itself and not from stagnant water in the bore).	х			The sampling devices continually purges the sample at the slotted zone until the field measurements stabilise (pH, TDS and EC), a sample is taken. Samples are taken from the same depth within the slotted section during each sampling event, with the required depth specified on the field record sheet.
3.5	Sampling containers are clearly marked in a durable manner, enabling clear identification of all samples in the laboratory	х			Dry sample containers are clearly labelled with a permanent marker.
3.6	Onsite analysis and field records are included in a report with the sample to the laboratory			x	SGS Laboratory (NATA Certified) does not require field results.
3.7	Are field notes recorded on the field data sheet including weather conditions (wind speed, cloud cover and temperature) and water sample (odour, colour, floating material etc.)	Х			All field sheets have been updated to capture any observations or information at the time of sampling and is noted down whilst in the field.
3.8	All field records are documented before leaving a sampling location	Х			All field records are documented before leaving a sampling location.
3.9	Observations or information on the conditions at the time of sampling that may assist in interpretation of the data are noted on the field record sheet or field notebook.	х			All field sheets have been updated to capture any observations or information at the time of sampling and is noted down whilst in the field.
3.10	Field Sampling: Field record sheet includes field register of sample number, site, time, date, type/technique, technician, field data sheet	Х			Field data sheet details this information.



Tropicana Gold Mine

3	Sample Collection	Compliance			
		Yes	No	N/A	Observations / Findings / Comments
3.11	Field data sheet describes the samples taken, the labels and details.	х			Field data sheet details this information.
3.12	The volume of sample collected is sufficient for the required analyses, including any repeat analyses.	х			Only containers provided by the laboratory are utilised.
	A sampling report is prepared with the following information:	Х			
	- location (and name) of sampling site, with coordinates and any other relevant locational information				
	- details of sampling point				
	- date of sampling				
	- method of sampling				
3.13	- time of sampling				This information is included in the field record sheet/procedure.
	- name of sampler				
	- general environmental and climatic conditions				
	- nature of pre-treatment				
	- preservation procedure				
	- data gathered in the field				
	- any information which may affect the results of the analysis.				
		12	0	1	400.9/
		13	1	13	100 %



4	Quality Control and Quality Assurance	Compliance			Observations (Findings / Commants
		Yes	No	N/A	Observations / Findings / Comments
4.1	QAQC process has been implemented	х			QA/QC process has been implemented and is included in the relevant procedure/s.
4.2	Sample blanks are prepared to test for contamination from the field, containers, equipment and transport.	х			Sample blanks are taken for all monitoring programmes.
4.3	Duplicate and replicate samples are taken as part of the sampling QA/QC	х			Duplicate samples are taken for monitoring events that have 10 or more sampling points and are captured on the Field Sheets.
4.4	Protocols specify how sampling staff are to be trained to use sampling equipment	х			Yes, the procedure describes how to collect a blank and duplicate sample where required. The requirement to take a duplicate and blank sample for each monitoring campaign is included in the field sheet.
			0	0	100 %
			I	4	

5	Sample storage and transport	Compliance			Observations / Findings / Commants
		Yes	No	N/A	Observations / Findings / Comments
5.1	Samples are delivered to the laboratory to meet the holding times (within 24 hours)	х			Sampling is undertaken with the aim to provide to the lab within 24 hours.
5.2	Samples are stored in an esky in the field and then refrigerated to cool to 8 degrees Celsius	х			Samples are always stored in an esky with ice bricks in the field and then refrigerated. Samples are dispatched with ice bricks also.
5.3	Sample storage and transport register of transport container number and sample numbers, date and time	х			Detailed within the Chain of Custody
		3	0	0	100 %
		3	1	3	



TGM Water Monitoring Methodology Internal Audit - Environmental Compliance

6	Record Management		Compliance		
o		Yes	No	N/A	 Observations / Findings / Comments
6.1	Calibrations and preventative maintenance are recorded carefully	х			Service records of the pump are maintained. Monthly calibration records are stored in hard copy (field sheet folder) and soft copy format (InfoOne).
6.2	All repairs to equipment and instruments are recorded as well as any incidents that could affect the reliability of the equipment.	х			Service records for repairs conducted both on and off site are available.
6.3	Laboratory results and data is backed up in case of system or file failure.	х			SharePoint system backs up laboratory data.
6.4	Chain of custody documentation in place	Х			Chain of custody forms in place for each sampling event.
6.5	Chain of custody records maintained	х			Chain of custody records are maintained in electronic copy (InfoOne).
		5	0	0	100 %
		5	1	5	100 %

7	Laboratory Analysis		Compliance		 Observations / Findings / Comments
		Yes	es No	N/A	
7.1	Analytical lab is NATA accredited	х			SGS laboratory is NATA accredited. Certificates of analysis provide confirmation of accreditation against requested analyses. Non-accredited analyses are noted by exception.
7.2	Laboratory Receipt of Samples: Laboratory register or transport container number and sample numbers, date and time.	Х			All samples are sent under chain of custody documentation, with each batch given unique number and identification for each individual sample. Time and date of sample receipt is recorded on documentation by the laboratory.
7.3	Laboratory storage of samples: Laboratory register of storage location, type, temperature, time and date	х			Laboratory provides records of sample temperature upon receipt.
7.4	Sample Preparation: Analysis register of sample (laboratory number), pre-treatment, date, technician	Х			Sample treatment is documented in appended information in laboratory documentation.



TGM Water Monitoring Methodology Internal Audit - Environmental Compliance

_			Compliance		
7	Laboratory Analysis	Yes	No	Observations / Findings / Comments N/A	Observations / Findings / Comments
7.5	Sample Analysis: Analysis register of instrument, calibration, technician, standard method, date, result	х			Sample treatment is documented in appended information in laboratory documentation
7.6	Analytes are clearly stated	Х			Analytes are clearly stated on COC and subsequent receipt notifications and analysis certificates.
7.7	Appropriate analytical methods identified	Х			
7.8	Analytical methods cover the range of concentrations expected	Х			
7.9	Analytical methods detect the minimum concentration of interest	х			
7.10	Analytical methods have sufficient accuracy and precision	х			
7.11	Samples are processed within the samples storage life	х			
7.12	Laboratory has appropriate equipment to undertake the analytical method chosen	х			
7.13	Laboratory facilities are suitable for planned analyses	х			Samples are analysed at a NATA accredited laboratory, all lab documentation received has standard assessments of accuracy
7.14	Laboratory staff have the expertise, training and competence to undertake the planned analyses	х			 and precision QA/QC. As the laboratory holds NATA accreditation, TGM have not
7.15	Laboratory has a data management system including: - track samples and data (chain of custody) - have written data entry protocols to ensure correct entry of data - enable associated data to be retrieved (e.g. nutrient concentration and flows to calculate nutrient loads) - have validation procedures to check accuracy of data - have appropriate storage and retrieval facilities to prevent loss of data and enable retrieval (for at least three years) based on current and expected information needs). - Procedures are in place to ensure information reaches the user	x			audited their procedures within the scope of this audit, however provided documentation of analysis indicates that these items have been sufficiently addressed.



Tropicana Gold Mine

TGM Water Monitoring Methodology Internal Audit - Environmental Compliance

7	Laboratory Analysis		Compliance		Observations / Findings / Oservation
		Yes	No	N/A	Observations / Findings / Comments
7.16	From documentation, the following information is available: - how the results were obtained? - samples unique identification - who the analyst was? - what test equipment was used? - the original observations and calculations? - how data transfers occur? - how standards were prepared? - the certified calibration solutions used, their stability and storage?			x	Not Applicable – this level of detail is associated with an offsite laboratory, which is outside the scope of the audit undertaken.
		15	0	1	400.9/
		16	1	16	100 %

Audit Score	57	1	57	100 %
-------------	----	---	----	-------



Appendix F – Threatened Species and Communities Management Strategy Audit



Audit undertaken by:	Leonie Pradella	Date of Audit:	04/12/2021
Supervisor:	Jordan Baker	Communicated:	

1	Clearing / Earthworks		Compliance place x in applicable box)		Observations / Findings / Comments
		Yes	No	N/A	observations / Finange / Comments
1.1	Disturbance to native vegetation is minimised with clearing confined to the minimum area practicable.	х			Clearing at TGM is approved through either the Ground Disturbance Permit (GDP) or Environment and Heritage Inspection (EIN) to minimise disturbance to native vegetation.
1.2	All areas requiring clearing are clearly delineated.	х			All clearing is clearly delineated by use of either pegging, flagging or use of GPS control in Surface Mining Equipment.
1.3	Declared Rare Flora (DRF) ¹ within 50 m of disturbance areas are visibly demarcated.	х			Currently no Threatened Flora at TGM. A combination of green and pink flagging tape is used to demarcate priority species identified in the field when planning disturbance. Whilst no Threatened flora are present, the process is in place to protect Threatened flora should they be identified, or existing priority status is upgraded.
1.4	All infrastructure (including the access roads) has/will been designed and located to avoid impacts on all known populations of DRF ¹ .	x			By default, with no Threatened Flora at TGM this has been achieved. This has been achieved in the past when there was Threatened Flora (e.g. former DRF ¹ <i>Conospermum toddii</i> now priority 4). Prior to clearing being undertaken, a GDP and EIN (when required) is completed. The GDP requires specific details of the proposed disturbance. During the GDP assessment process, a desktop assessment is undertaken to determine if there will be any impacts to Threatened Flora or Fauna, and whether the proposed disturbance can be relocated to avoid these values. An EIN (pre-clearing inspection) is also undertaken to check the proposed clearing envelope for other environmental values which have not been detected previously.
1.5	Infrastructure areas have/will be designed and located to avoid known locations of Priority flora where reasonably practical.	х			Prior to clearing being undertaken, a GDP and EIN (when required) is completed. The GDP requires specific details of the proposed disturbance. During the GDP assessment process, a desktop assessment is undertaken to determine if there will be any impacts to environmental values such as priority flora and whether the proposed disturbance can be relocated to avoid the priority flora. An EIN (pre-clearing inspection) is also undertaken to check the proposed clearing envelope for other environmental values which have not been detected previously.
1.6	Surface water diversion systems will be incorporated into the design of the Operational Area to minimise impacts to surface water flow.	х			The TGM Operational Area is located in an area with little natural drainage flow (other than the chain of small lakes linked to Lake Rason). Surface water flows require substantial rain to be triggered. To minimise interaction with surface water, diversion of water flows around the mine site is achieved by bunding, waste landform toe drains/bunds, roads and the site diversion drain.



1	Clearing / Earthworks		Compliance (place x in applicable box)		Observations / Findings / Comments
•		Yes	No	N/A	observations / Finalitys / Comments
1.7	The operational area layout has been designed to minimise impacts to surface water flow	х			In addition to the site diversion drain, placement of infrastructure such as waste landforms, TSF and roads practically eliminates external runoff entering the mine site.
1.8	Infrastructure has been located to minimise fragmentation of important habitat.	х			TGM has a relatively compact footprint surrounding the open pits to minimise fragmentation. Other than habitats within the direct disturbance footprint of the pits and waste landforms (which were assessed at the time of the PER), infrastructure has been located to avoid Threatened Fauna habitat and areas with high concentrations of sand dunes.
1.9	Fire protocols have been implemented to reduce the risk of fire.	x			Fire breaks are installed and maintained in high-risk areas such as around the village. Fire precautions undertaken for exploration in vegetated areas. Several immediate response procedures have been developed for implementation as part of TGM's Emergency Management Plan including process plant, explosives, tyre, oxygen, switch room and bushfire.
1.10	Fire breaks have been established adjacent to high risk areas	x			Fire breaks located in the following locations: Village, Aerodrome, Wastewater Treatment Facility, Waste Management Facility, Explosives Magazine, communications towers along the TGM Access Road and the Process Water Supply Borefield power station/transfer pond/communications tower compound.
1.11	No extensions to the pit or amendments have been undertaken without further troglobiotic surveys	х			Pits remain within the total approved footprint of 400 ha.
1.12	Disturbance to critical habitat has been avoided (sand dune systems suitable for Marsupial Moles, Sandhill Dunnarts and the Mulgara).	x			Environmental values were taken into consideration during project footprint design, minimising impacts to critical habitat. Clearing is subject to the GDP and EIN processes aim to avoid impacting habitat areas.
1.13	Disturbance to possible Malleefowl and Sandhill Dunnart habitats has been minimised where practicable (including areas of spinifex unburnt between eight and 38 years).	x			With the passage of lightning-initiated bushfires through the general area in recent years, greater emphasis has been placed on minimising impacts to long unburnt vegetation (not just spinifex). Clearing is subject to the GDP and EIN processes aim to avoid impacting habitat areas.
1.14	Locations of critical Threatened Fauna habitat have been avoided (including Mallee fowl mounds, Bustard nests and sand dunes).	×			All known Threatened Fauna habitat is recorded in MapInfo to assist with GDP and EIN processes. An initial desktop assessment is conducted for both processes which requires the employee to review layers relating to environmental values (flora, fauna and heritage) prior to progressing to the EIN field assessment. Should critical Threatened Fauna habitat be located at either stage an appropriately sized buffer is placed around the area to ensure its protection. It is noted Bustards are no longer listed as specially protected or priority fauna.



1	Clearing / Earthworks		Compliance (place x in applicable box)		Observations / Findings / Comments
	~	Yes	No	N/A	
1.15	Locations of Priority Ecological Communities (PEC) have been avoided where practicable.	х			No additional disturbance along the TGM Mine Access Road, sections of which are located with the PEC, occurred during the reporting period.
1.16	Removal of large mature habitat trees has been avoided (particularly Marble Gum) where reasonably practicable.	х			Project footprints have sought to minimise removal of mature habitat trees. During clearing, large trees which could not be avoided were marked and stockpiled separately for use in rehabilitation.
1.17	Rehabilitation is undertaken as soon as is practicable.	х			Project is currently in a phase where limited areas are available for rehabilitation. Borrow pits along the access road have been rehabilitated. The "Ground Zero" borrow pit has also been rehabilitated.
1.18	Rehabilitation areas are monitored for presence of weeds	х			Rehabilitation areas to date are relatively small and are monitored on an opportunistic basis.
1.19	Information on current flora and fauna conservation status is maintained		х		The Threatened Species and Communities Management Strategy is updated to reflect changes in listings.
1.20	Site induction includes information on conservation significant flora, vegetation, fauna and habitat.	х			Site induction covers content on flora and fauna in the region. All employees are provided with access to a handbook which provides information on threatened species (flora and fauna) at TGM.
1.21	Open trenches are cleared and inspected for fauna at sunrise and sunset.	х			Construction of the Process Water Supply Borefield was completed in 2012/13.
1.22	Trenches do not exceed a length capable of being inspected by fauna clearing person.	х			Construction of the Process Water Supply Borefield was completed in 2012/13. Trenches inspected were of a length appropriate that the fauna clearing person could get to the trenches within the required timeframes (three hours after sunrise and three hours after sunset).
1.23	Fauna refuges and/or egress ramps are placed in the trench at 50 m intervals	х			Construction of the Process Water Supply Borefield was completed in 2012/13.
		23	1	0	06.9/
		22	1	23	96 %



2	Compliance Environmentally Hazardous Substances (place x in applicable box		ce able box)	Observations / Findings / Comments	
-		Yes	No	N/A	observations / Findings / Comments
2.1	Avoiding critical habitat in the placement of storage, re- fuelling, handling and disposal facilities	x			The project footprint was placed to avoid critical habitat. Hydrocarbon storage, handling and disposal facilities occur on cleared areas. The only facilities near vegetation/habitat are gen sets for bore pumps at borefields although these are also on cleared pads for pump maintenance, vehicle turnaround and fire protection.
2.2	All pipelines are buried or bunded, have leak detection systems and automatic cut off systems	x			Pipelines are buried or bunded. Pipelines have leak detection and alarm through to the Tropicana Operations Centre, with the ability to remotely activate cut off systems rather than automatic cut off systems. Intent achieved.
2.3	The pipeline corridor to the Minigwal borefield avoids threatened or conservation significant species	х			The pipeline corridor and borefield was designed to avoid impacts of Priority Flora and Threatened Fauna.
2.4	Hydrocarbons and chemicals are stored as per site procedures and Australian Standard 1940	х			Facility inspections and audits are undertaken regularly to ensure hydrocarbons and chemicals are stored appropriately. Chemicals stored to the relevant Australian Standard rather than just AS 1940. Intent achieved.
2.5	Dangerous Goods licensing covers all hazardous materials on site	x			Tropicana Gold Mine currently holds Dangerous Goods Licence # DGS020989. It is noted this commitment has practical limitations as Dangerous Goods are substances when transported have potential for an immediate impact, whereas hazardous substances can be any substance which can have ether immediate (acute) or long term (chronic) health impacts. Therefore, some hazardous substances may not be possible to be classified as dangerous goods. From an intent perspective, the Chemical Request process ensure that the Dangerous Goods Licence and risk of each chemical is considered prior to its approval for use on site.
2.6	Evidence of appropriate spill containment at refuelling bays	x			Spill kits are located at refuelling bays and at bulk storage facilities.
2.7	Evidence of implementation of Emergency Response Procedures	x			Emergency response procedures are detailed in TGM Emergency Management Plan and ERT Procedures Manual. Immediate Response Action Sheets for Environmentally Hazardous Substances include: ERT Action Sheet 2 – Hydrochloric Acid Incident ERT Action Sheet 3 – Sodium Hydroxide Incident ERT Action Sheet 3 – Sodium Hydroxide Incident ERT Action Sheet 4 – Lead Nitrate Incident ERT Action Sheet 5 – Lime Incident ERT Action Sheet 6 – Diesel Incident ERT Action Sheet 21 – Sodium Cyanide Solution Incident During the reporting period, several HAZMAT emergency response exercises were undertaken.



2	Environmentally Hazardous Substances	Compliance (place x in applicable box)			Observations / Findings / Comments
		Yes	No	N/A	
2.8	Evidence of spill kit and emergency response training records for relevant staff.	x			Spill training is delivered as part of the TGM General Induction and provides information on spill kits with a specific question in the assessment. The ERT are trained to a higher level and these modules are part of a National Certification. Records are held by ERT. During the year 6 ERT response drills conducted for Cyanide incident and HAZMAT exercises all of which were captured in INX InControl.
		8	0	0	100 %
		8	1	8	100 %

3	General Waste	Compliance (place x in applicable box)			Observations / Findings / Comments
		Yes	No	N/A	
3.1	Housekeeping and strict waste management practices	х			Waste management practices are in place for disposal of inert and putrescible wastes, recyclable wastes and controlled wastes.
3.2	All domestic waste is disposed within the licensed waste management facility	Х			The Waste Management Facility is listed on the prescribed premises license.
3.3	All domestic rubbish bins have lids	х			Wheelie bins with lids are utilised for domestic waste.
3.4	Waste stations are labelled for the appropriate segregation of waste (e.g. recyclables, general waste, hydrocarbon waste)	х			Waste streams are managed by dedicated colour coded bins.
3.5	Putrescible and inert waste is disposed of and covered within the licensed waste management facility.	х			Landfill at the Waste Management Facility contains dedicated putrescible and inert waste trenches which are covered at regular intervals.
		5	0	0	400 %
		5	1	5	100 %



4	4 Tailings		omplianc		Observations / Findings / Comments	
		Yes No N		N/A		
4.1	The TSF design contains any potentially contaminated runoff, preventing uncontrolled discharge.	х	x		The TSF design allows for a total freeboard of at least 500 mm. During the reporting period the total stormwater storage within the TSF remained greater than the Probable Maximum Precipitation (PMP) event, satisfying the requirement of this commitment.	
4.2	WAD CN levels in free water on the TSF do not exceed 50 mg/L	х			Supernatant WAD CN levels have ranged between 1.6 and 25.4 mg/L with an average of 12.4 mg/L.	
4.3	Compliance with the International Cyanide Management Code	х	x		GM was initially certified under the Cyanide Code in August 2017 with recertificatio completed in November 2020.	
4.4	Animal access is restricted	x			Animal access around the TSF is managed by a combination of fencing and landform slopes of the TSF. Freshwater fauna ponds have been placed in locations outside of the TSF which preferentially attract fauna away from the TSF. These are frequented by avian and non-avian fauna.	
4.5	The TSF Management Strategy has been implemented	х			Tailings Storage Facility Operating Manual is maintained and implemented to provide TGM personnel with information to operate the TSF in line with design parameters.	
4.6	TSF design limits seepage through the installation of a basin liner, seepage recovery system and water recovery.		x		Groundwater monitoring around the TSF has indicated that TSF seepage is occurring at rates greater than the design intent. TGM has implemented a Seepage Mitigation Project to minimise the potential impacts of the seepage on the surrounding environment.	
4.7	Operation of TSF limits volume of water stored on the TSF at any one time (through re-use)	х			Under normal operations, Processing actively seeks to minimise the amount of water stored on the TSF	
		6	1	0	86 %	
			1	7	00 /0	



5	Dust	Compliance (place x in applicable box)			Observations / Findings / Comments	
		Yes No N/A		N/A		
5.1	Evidence of implementation of the CEMS and OEMS	х	x		Superseded by implementation of an environmental management system certified to ISO 14001.	
5.2	Disturbance is minimised, and progressive rehabilitation undertaken to reduce the potential for dust generation from cleared areas.	х	x		Disturbance is undertaken progressively to minimise dust generation. Progressive rehabilitation has been undertaken where possible however, the project is currently in a phase where limited areas are available for rehabilitation.	
5.3	Road speeds are limited to reduce dust generation.	х	x		Speed limits on site do not exceed 60 km/h. Access road permits speed up to 80 km/ h. All employees are required to drive to the conditions.	
5.4	Growth medium stripping and clearing activities are undertaken in appropriate weather conditions	х			Growth medium is stripped in dry conditions only.	
5.5	Dust suppression techniques are implemented.	х			Dust suppression, including water carts and conveyor sprinklers/sprayers are utilised to reduce dust generated onsite.	
		5	0	0	100 %	
		5	1	5		

6	Noise/ Vibration	Compliance (place x in applicable box)			Observations / Findings / Comments	
			No	N/A		
6.1	Noise levels acceptable		x		Impractical to assess and arguably does not advance the cause of Threatened Species Management. Recommend deleting in next review of TSCMS.	
6.2	Vibration associated with blasting is being controlled		х		Impractical to assess and arguably does not advance the cause of Threatened Species Management. Recommend deleting in next review of TSCMS.	
			0	2	NA 9/	
			1	2	NA %	



7	Water Sources / Storage	Compliance (place x in applicable box)			Observations / Findings / Comments		
		Yes	No	N/A			
7.1	Water storage areas are fenced		x		Twin Turkeys nest, Kamikaze Turkeys nest, WWTP Ponds, Ground Zero Water Storage Pond, Process Water Ponds, Process Water Supply Borefield Storage Pond, and AMA Ponds are fenced with lockable gates. The Macmahon's Washdown Pond next to the workshop is not fenced. Whilst not being fully compliant the workshop area is occupied 24 hours a day with informal inspections occurring.		
7.2	Fauna egress and/or nets have been incorporated into permanent water storage sites	х			Scramble mats and or nets are installed. The majority of ponds also have textured HDPE liners.		
7.3	Evidence of fauna deterrent methods	х	x		In addition to fencing and fauna egress, artificial water ponds are in place to preferentially attract fauna to these ponds in lieu of the TSF.		
			1	0	67.9/		
		2	1	3	67 %		

8	Erosion / Sedimentation	Compliance (place x in applicable box)			Observations / Findings / Comments		
		Yes	No	N/A			
8.1	Routine inspections of erosion and sediment control structures	x	x		Inspection of site diversions and drains and sediment traps on landforms is undertaken in conjunction with surface water monitoring post significant rainfall events. Environmental Workplace Inspections are conducted regularly and cover erosion and sediment control structures throughout TGM.		
8.2	Evidence of stormwater drains within the operational area.	x			Large drain established from edge of the ROM to beyond the TSF during construction.		
8.3	Installation of an effective diversion system to separate clean and dirty water	x			Toe/catch drains are installed around waste landforms and TSF to intercept sediment. Evidence of minor past sediment release adjacent to ROM, from an event in previous years. TGM Access Road and Village Road act to divert clear runoff from runoff entering site diversion drain. Site diversion drain allows water to bypass the TSF without ponding against the TSF embankment		
8.4	Evidence of dust control measures	х			Dust suppression measures in place - water carts, sprinklers on stockpiles.		
	·	4	0	0	400%		
		4	1	4	100%		



9	Terrestrial Ecosystems - Fire Regimes		Compliand		Observations / Findings / Comments	
9	Terrestrial Leosystems - The Regimes	Yes	No	N/A	Observations / Findings / Comments	
9.1	Flammable liquids are stored appropriately	х			Flammable liquids are stored as per Dangerous Goods Safety Act. In almost all cases items requiring petrol (flammable liquid) have been substituted with diesel powered (C1 combustible) engines.	
9.2	Fire protocols have been implemented to reduce the risk of fire	x			 Fire protocols implemented include: Fire breaks at strategic/high risk locations; Protocols to close the TGM Access road at both the TGM and Pinjin ends of the road and suspend DIDO authorisations for vehicles coming to/from site in the event of fire risk along the Pinjin Infrastructure corridor; Fire prevention and response procedures for various fire types including bushfire. Like most bushfires in regional Western Australia TGM does not actively engage with bushfires, unless there is a threat to people or property. When bushfires come close to the mine, additional precautions are triggered including back burning against natural containment lines such as roads after consultation with DBCA and Shire of Menzies. As an example, a bushfire on 23 January 2019 approached TGM from the northwest putting the village at risk. Preventative measures adopted included: Activation of the Incident Management Team and Emergency Response Team with continuous on duty emergency response personnel; An emergency GDP to upgrade the village firebreak from the direction of the fire; Review of muster points in the event evacuation was required; Review of access points around the village for Mining fleet water carts. 	
9.3	Fire breaks have been established adjacent to high risk areas	x			Fire breaks located in the following locations: Village, Aerodrome, Wastewater Treatment Facility, Waste Management Facility, Explosives Magazine, communications towers along the TGM Access Road and the Process Water Supply Borefield power station/transfer pond/communications tower compound. Firebreaks will be installed/upgraded if there is an imminent risk of fire.	
9.4	Designated smoking areas and provision of appropriate cigarette disposal.	х			Designated smoking areas established on site.	
9.5	Collaboration with regulators to reduce the risk of fires	x			TGM works actively with and regularly collaborates with the DBCA regarding cooperation, fire regimes and bush fire liaison in the area. TGM has also previously worked closely with DFES regarding fire preparedness of the village and appropriate prescribed burning regimes.	
			0	0	100%	
			1	5		



10	Terrestrial Ecosystems - Invasive Flora		omplianc		Observations / Findings / Comments			
			Yes No N/A					
10.1	Invasive flora management procedures have been implemented	х			Equipment Mobilisation Hygiene Inspection process implemented for equipment mobilising to site. Targeted inspections of high-risk areas post rainfall events.			
10.2	Strict vehicle hygiene practices implemented	x	x		Upon arrival to site, the Compliance Officer and /or Environment team will inspect all equipment to ensure it is free of soil or vegetative matter and free of hydrocarbon leaks/frayed hoses.			
10.3	Inductions and training promote awareness of weeds	х	x		Induction includes content on weeds and the strict vehicle mobilisation protocols. Toolbox topics and training materials target potential weed species.			
10.4	Inspections are undertaken to record invasive flora infestation or changes in invasive flora.	x	x		Targeted inspections of high-risk areas post rainfall events. Monthly workplace inspections include the requirement to inspect all workspaces for the presence of weeds			
10.5	All soil brought to site is certified weed free.	х			No soil brought to site during the reporting period			
10.6	Control and treatment measures for weeds are developed in consultation with DPaW where appropriate	x			Buffel grass was identified in March 2021 in one location on site, the plants have been removed and inspections are being undertaken of the area.			
10.7	Clean seed and local seed only to be harvested for use in rehabilitation	x			Seed is harvested, cleaned and stored by a reputable company. Seed is only collected within a close range of TGM.			
		7	0	0	100 %			
		7	1	7				



11	Terrestrial Ecosystems - Invasive Fauna	Compliance (place x in applicable box)			Observations / Findings / Comments			
		Yes	Yes No N/A					
11.1	No pets on site	x			TGM is a FIFO operation and no pets are allowed on flights/site.			
11.2	Putrescible waste is disposed of in the licensed waste management facility	X			Putrescible waste is disposed into putrescible waste trench at the Waste Management Facility under Prescribed Premises Licence 8676/2012/1.			
11.3	Water storage facilities are fenced	x			Twin Turkeys nest, Kamikaze Turkeys nest, WWTP Ponds, Ground Zero Water Storage Pond, Process Water Ponds, Process Water Supply Borefield Storage Pond, and AMA Ponds are fenced with lockable gates. The Macmahon's Washdown Pond next to the workshop is not fenced. Whilst not being fully compliant the workshop area is occupied 24 hours a day with informal inspections occurring.			
11.4	Stormwater management around site minimises ponding	х			Ponding after significant rainfall events typically lasts a very short time due to the sandy nature of the underlying soil in most locations.			
11.5	Taps are maintained to prevent leaks	x			Planned maintenance, inspections and work requests for all pipelines, fixtures and fittings.			
		4	4 1 0		80 %			
			1	5	80 %			

12	Terrestrial Ecosystems - Traffic	Compliance (place x in applicable box)			Observations / Findings / Comments	
		Yes No N/A		N/A		
12.1	Speed limits consider interaction with and impacts to threatened fauna	х			Speed limits on site do not exceed 60 km/h. Access road permits speed up to 80 km/ h. All employees are required to drive to the conditions.	
12.2	Infrastructure corridors have avoided bisecting critical habitats	x			Environmental values were taken into consideration during project footprint design, minimising impacts to mapped Threatened Fauna habitat.	
12.3	Evidence of signs present in areas of threatened fauna habitat along roadsides		x		Signs have not been installed. However, roads have substantial windrows preventing off-road access. Along tracks signage is not practicable.	
12.4	No evidence of unauthorised off-road driving	х			Impractical to audit. However, induction reinforces off-road driving is not permitted on site without specific authorisation such as a Programme of Works for exploration.	
			0	0	75.9/	
		3	Ι	4	75 %	



13	Terrestrial Ecosystems - Increase Use of Region	Compliance (place x in applicable box)			Observations / Findings / Comments		
	Nature Reserves		No	N/A			
13.1	Restrict vehicle movement and unauthorised use of the mine access road.	х	X		DIDO forms required to drive to site - requiring GM approval. 'No Unauthorised Access' signage installed at the start of and at various access points to the road to discourage use by the general public.		
		1	0	0	100 %		
			1	1			

FINAL AUDIT SCORE	72	1	77	94 %	
-------------------	----	---	----	------	--

Notes:

¹Declared Rare Flora (DRF) has been renamed to Threatened Flora under The Wildlife Conservation (Specially Protected Fauna) Notice 2018 and the Wildlife Conservation (Rare Flora) Notice 2018 when transitioned under regulations 170, 171 and 172 of the Biodiversity Conservation Regulations 2018 to be the lists of Threatened, Extinct and Specially Protected species under Part 2 of the Biodiversity Conservation Act 2016.



Appendix G – Ground Disturbance Permits





Prior to completing a Ground Disturbance Permit the Requestor shall verify that proposed activities are within approved boundaries using TGM GIS database and/or discussion with the Environment team.

Part A – Application Det	ails (Requ	lestor to complete)	GM - GDP -	28	3						
Date of application:09/02	2/2021		Date/s of propose	Date/s of proposed disturbance: 16/02//2021							
Expected clearing comp	letion date	e: 23/02/2021									
Request completed by:		Name: Steven Pimble	tt	Depar	rtment: Mine Planning						
Activity to be conducted	by:	Department/Contracto	r: Macmahon								
Part B – Scope of Grou	und Distu	rbance (Requestor to c	omplete)								
		Haul Road 11 R	ealignment New D	Distur	bance						
Ground Disturbance and use: (If unsure speak to the Environment Departmer		Land Use: Haul Road	/s	Area	a of disturbance (ha):	1.507					
Tenement/s being distur	bed:	M39/1096									
Location of disturbance	activity:	See attached map.									
Spatial files attached:		YES									
		Haul Road 11 Re	alignment Land U	lse Ch	nanges						
		YES 🖂									
		Previous Land Use: A	Previous Land Use: Access Road/Tracks								
Is a Land Use Change re	-	New Land Use: Haul	NO 🗌								
(If the area is already dis by an existing activity the	en a	Area of Land Use Cha									
Land Use Change is req Ensure the Land Use Ch	hange is	Previous Land Use: H									
not the result of unneces overlapping spatial files)		New Land Use: Haul									
		Area of Land Use Cha									
		See attached map.									
Disturbance method:		Drive Over	Raised Blade		Bucket Touch	Full Clear >3cm					
Does the disturbance reany excavation greater t mm or occur within the p of infrastructure? (<i>i.e. ov</i> <i>powerlines</i>)	han 150 broximity	YES ⊠ If Yes – consult releva approvals (i.e. Excava	NO 🗆								
		YES 🛛 NO 🗆									
Will growth medium be collected?		If no, provide a reason:									
		If yes, what depth: 300mm Stockpile location: GM06 growth medium stockpile									
		YES X NO		1 3100	(pile						
Will vegetation be collec	ted?	If no, provide a reasor									
Description		THIS DOCUMENT IS UNC	ONTROLLED IN HA	PY FORMAT							
Document Name Document Owner	Lane, Ro		Last Approv			1 of 4 Stewart, Douglas					
Issue Date	30/09/20	20	Next Review	/ Date	1	20/10/2021					



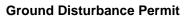


	Vegetation Type/s – Large	trees/Scrub 🛛 Shrubs/Mixed 🖂	Other:	
	Stockpile location: GM06 VSM Stockpile			
Part C – Disturbance Delineation	n (Requestor or Survey to co	mplete)		
Will the disturbance boundary	YES 🗌		NO 🛛	
be delineated in the field by Survey?	Date of delineation:	Delineated by:		
Method of delineation:	Flagging Image: Minestar Minestar Pegging Area surrounded by existing disturbance Image: Minestar Image: Minestar Other Image: Pegging Image: Minestar			
Part D – Environment Assessme	ent (Environment team to cor	nplete)		
Is the proposed disturbance activity within approval limits?	YES 🛛 NO 🗌			
Disturbance allocated to:	Mining Proposal 🛛	Other		
	Approval id/s: MP20141224	4 / REG ID:53515		
	YES 🗌			
Area inspection required? (EIN report must be attached if inspection is required)	Date inspected:		NO 🖾	
	Inspected by:			
Is the disturbance within the	YES 🗌			
proximity of any Environmental or Heritage values?	Value/s identified: NO			
	Distance from (m):			
Clearing Permit Reference:	Clearing Permit Reference: PERMIT REFERENCE NUMBER: TGM - GDP - 283			
Approval Granted: Date: 24/02/2021 Name: Michael Pezzaniti Signature: Environment Superintendent or delegate authorised to sign		<u>Approval Not Granted:</u> Date: Name: Signature: <i>Environment Superintendent or delegate authorised to sign</i>		
Spatial files emailed to GIS Office	r (TGM CAD/GIS) ? YE	S NO 🗆		
Part E – Approval Conditions (Requestor to sign, scan, and return to Environment Department)				
Approval Comments or Conditions	 This GDP authorises: a. Clearing of 1.507 ha of new disturbance for the purpose of Haul Road/s. b. Land use change of 0.418 ha of Access Road/Tracks to Haul Road/s. c. Land use change of 0.991 ha of Hardstand/Laydown Areas to Haul Road/s. This GDP does not provide authorisation for any additional permits that may be required. All GM, VSM and large trees are to be collected and stockpiled at GM06. The cleared area must be surveyed upon completion and the data provided to TGM CAD/GIS. 			

THIS DOCUMENT IS UNCONTROLLED IN HARD COPY FORMAT				
Document Name	Ground Disturbance Permit		2 of 4	
Document Owner	Lane, Rosemarie	Last Approved By	Stewart, Douglas	
Issue Date	30/09/2020	Next Review Date	20/10/2021	







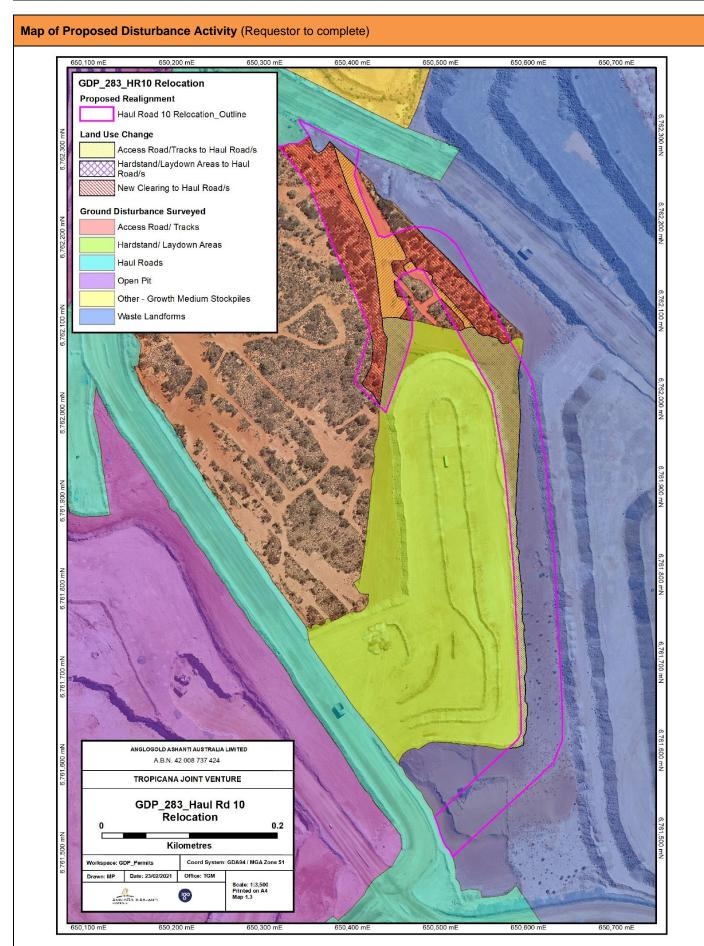


	Date:
GDP Requestor Review of Conditions	Name:
	Signature:

THIS DOCUMENT IS UNCONTROLLED IN HARD COPY FORMAT			
Document Name	ent Name Ground Disturbance Permit		3 of 4
Document Owner	Lane, Rosemarie	Last Approved By	Stewart, Douglas
Issue Date	30/09/2020	Next Review Date	20/10/2021







THIS DOCUMENT IS UNCONTROLLED IN HARD COPY FORMAT				
Document Name Ground Disturbance Permit		4 of 4		
Document Owner	Lane, Rosemarie	Last Approved By	Stewart, Douglas	
Issue Date	30/09/2020	Next Review Date	20/10/2021	





Prior to completing a Ground Disturbance Permit the Requestor shall verify that proposed activities are within approved boundaries using TGM GIS database and/or discussion with the Environment team.

Part A – Application Detail	s (Requestor to complete)	TGM - GDP ·	- 289			
Date of application: 26/05/2021 Date/s of proposed disturbance: ASAP						
Expected clearing completio	n date: Once approved					
Request completed by:	Name: Steven Pin	Name: Steven Pimblett Department: Mine Planning				
Activity to be conducted by:	Department/Contra	Department/Contractor: Macmahon				
Part B – Scope of Ground	Disturbance (Requestor t	to complete)				
Ground Disturbance and lan	d Land Use: Waste	Land Use: Waste Landforms Area of disturbance (ha): 0.372				
use:	-	and/Laydown Areas	Area of disturbance		0.298	
(If unsure speak to the Environment Department)		al Ground Disturbance		0.670		
Tenement/s being disturbed						
Location of disturbance activ		<u></u>				
		J.				
Spatial files attached:	<u>YES</u>					
	YES 🛛					
		Previous Land Use: Other - Growth Medium Stockpile/s				
	New Land Use: W	New Land Use: Waste Landforms				
Is a Land Use Change requi	red?	Area of Land Use Change (ha): 3.159				
(If the area is already disturk by an existing activity then a	Jeu	Previous Land Use: Haul Road/s				
Land Use Change is require	d. New Land Use: W	New Land Use: Waste Landforms				
Ensure the Land Use Chang not the result of unnecessar		Area of Land Use Change (ha): 0.2106				
overlapping spatial files)	Previous Land Use	Previous Land Use: Other - Growth Medium Stockpile/s				
	New Land Use: Ha	New Land Use: Hardstand/Laydown Areas				
	Area of Land Use	Area of Land Use Change (ha): 2.574				
	See attached map	See attached map for land use changes.				
Disturbance method:	Drive Over	Raised Blade	Bucket Touch	Full Cle	ar >3cm 🛛	
Does the disturbance require any excavation greater than mm or occur within the proxi of infrastructure? (<i>i.e. overhe</i> <i>powerlines</i>)	150 YES ⊠ ^{mity} <i>If Yes – consult re</i>	YES IM If Yes – consult relevant department/s and complete required NO approvals (i.e. Excavation and Penetration Permit)				
	YES 🛛	YES NO				
Will growth medium be	If no, provide a rea	If no, provide a reason:				
collected?		If yes, what depth: 300mm				
Stockpile location: GM07 growth medium stockpile Will vegetation be collected? YES X						
	YES 🛛 I	NO				
Document Name Gr		JNCONTROLLED IN HARE			1 of 3	
	ne, Rosemarie /09/2020	Last Approved Next Review D		S	tewart, Douglas 20/10/2021	



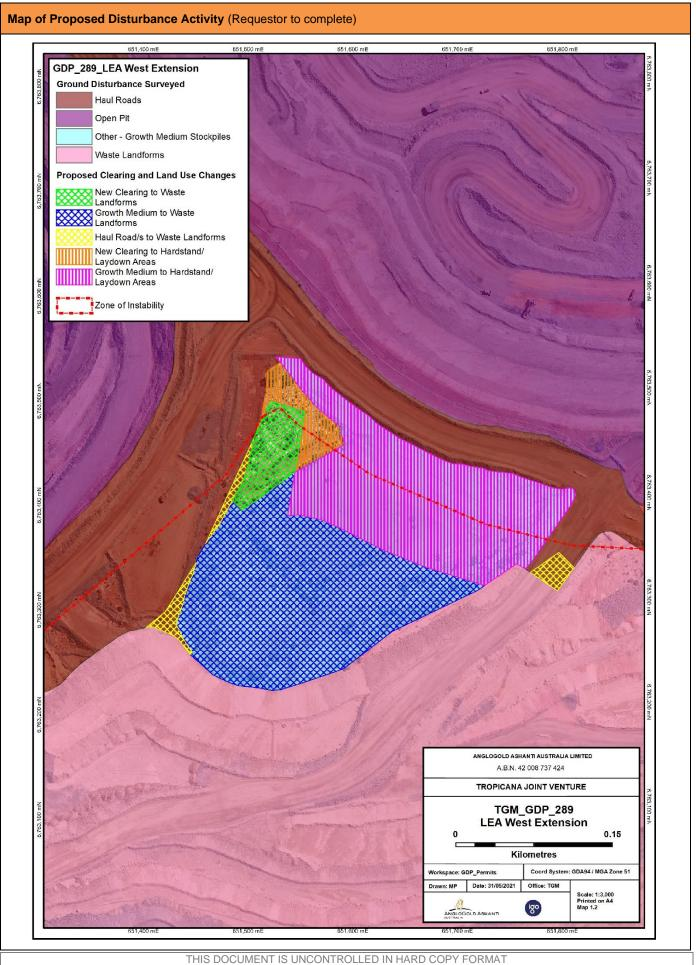


	Vegetation Type/s – Large	trees/Scrub	Other:		
	Stockpile location: GM07 VSM Stockpile				
Part C – Disturbance Deline	ation (Requestor or Survey to co	omplete)			
Will the disturbance boundary be delineated in the field by	YES 🗌	YES 🗌			
Survey?	Date of delineation:	Delineated by:	- NO ⊠		
	Flagging	Minestar 🛛	Pegging		
Method of delineation:	Area surrounded by existin	-			
	Other 🗌 - please specif	-			
	ssment (Environment team to co	mplete)			
Is the proposed disturbance activity within approval limits?	YES 🛛 NO 🗌				
Disturbance allocated to:	Mining Proposal 🛛	Other			
	Approval id/s: MP2014122	4 / REG ID:53515			
	YES 🗌				
Area inspection required? (EIN report must be attached inspection is required)	if Date inspected:		NO 🛛		
	Inspected by:				
Is the disturbance within the	YES 🗌	YES 🗌			
proximity of any Environment or Heritage values?	al Value/s identified:		NO 🛛		
	Distance from (m):	Distance from (m):			
Clearing Permit Reference:	PERMIT REFERENCE NU	MBER: TGM - GDP - 289			
<u>Approv</u>	al Granted:	Approval Not Gra	nted:		
Date: 31/05/2021		Date:			
Name: Michael Pezzaniti		Name:			
Signature:	\sim	Signature: Environment Coordinator or delegate authorised to sign			
Environment Coordinator or c	blogate authorized to sign	Environment Coordinator or delegate a	authorised to sign		
Spatial files emailed to GIS O	fficer (TGM CAD/GIS) ?	ES 🛛 NO 🗆			
Part E – Approval Conditions (Requestor to sign, scan, and return to Environment Department)					
This GDP authorises:					
		 Clearing of 0.372 ha of new disturbance for the purpose of Waste Landforms and 0.298 ha for the purpose of Hardstand/Laydown Areas. 			
	a. Land use cha	a. Land use change of 3.159 ha of Other - Growth Medium Stockpile/s;			
Approval Comments or Conditions	c. Land use cha	· · · · · · · · · · · · · · · · · · ·			
		Hardstand/Laydown Areas. 2. This GDP does not provide authorisation for any additional permits that may be required.			
		3. All GM, VSM and large trees are to be collected and stockpiled at GM07.			
CAD/GIS.					
GDP Requestor Review of	Date:				
Conditions	Name:				
	Signature:				
THIS DOCUMENT IS UNCONTROLLED IN HARD COPY FORMAT					

THIS DOCOMENT IS UNCONTROLLED IN HARD COFT FORMAT				
Document Name	Ground Disturbance Permit		2 of 3	
Document Owner	Lane, Rosemarie	Last Approved By	Stewart, Douglas	
Issue Date	30/09/2020	Next Review Date	20/10/2021	







Document Name	Ground Disturbance Permit		3 of 3	
Document Owner	Lane, Rosemarie	Last Approved By	Stewart, Douglas	
Issue Date	30/09/2020	Next Review Date	20/10/2021	



Appendix H – Vegetation Monitoring Report